

RESOLUTION OF THE NEW JERSEY PINELANDS COMMISSION

NO. PC4-1631	
TITLE: Approving With Conditions an Application for Public Development and Certificate Appropriateness (Application Number 1984-0655.031)	of
Commissioner <u>ball</u> moves and Commissioner <u>Lombauer</u> seconds the motion that:	······································
WHEREAS, the Pinelands Commission has reviewed the Public Development Application Report	and

WHEREAS, the Pinelands Commission has reviewed the Public Development Application Report and Certificate of Appropriateness and the recommendation of the Executive Director that the following application be approved with conditions:

1984-0655.031

Applicant:

South Jersey Transportation Authority

Municipality:

Egg Harbor Township

Management Area:

Pinelands Regional Growth Area

Date of Report:

September 23, 2016

Proposed Development:

Widening of the Atlantic City Expressway Bridge No. 20.

WHEREAS, no request for a hearing before the Office of Administrative Law concerning the Executive Director's recommendation has been received for this application; and

WHEREAS, the Pinelands Commission hereby adopts the Conclusion of the Executive Director for the proposed development; and

WHEREAS, the Pinelands Commission hereby determines that the proposed public development and Certificate of Appropriateness both conform to the standards for approving an application for public development set forth in N.J.A.C. 7:50-4.57 and the standards for approving a Certificate of Appropriateness set forth in N.J.A.C. 7:50-6.156 if the conditions recommended by the Executive Director are imposed; and

WHEREAS, pursuant to N.J.S.A. 13A-5h, no action authorized by the Commission shall have force or effect until ten (10) days, Saturdays, Sundays and public holidays excepted, after a copy of the minutes of the meeting of the Commission has been delivered to the Governor for review, unless prior to expiration of the review period and Governor shall approve same, in which case the action shall become effective upon such approval; and

NOW, THEREFORE BE IT RESOLVED that Application Number 1984-0655.031 for public development and a Certificate of Appropriateness is hereby approved subject to the conditions recommended by the Executive Director:

Record of Commission Votes

	AYE	NAY	NP	A/R*		AYE	NAY	NP	A/R*		AYE	NAY	NP	A/R*
Ashmun	X				DiBello	1				McGlinchey	×			
Avery	X				Galletta					Prickett	⟨X			
Barr	ス				Jannarone	又				Quinn	X			
Brown			X		Lloyd	~				Rohan Green	X			
Chila	X				Lohbauer	<u> </u>				Earlen ·	X			

* A = Abstained / R = Recused

Adopted at a meeting of the Pinelands Commission

Wancy Wittenberg Executive Director Kean Carle, Sean W. Earlen

Chairman



State of New Jersey

THE PINELANDS COMMISSION PO Box 359 NEW LISBON, NJ 08064 (609) 894-7300

www.nj.gov/pinelands

General Information: Info@njpines.state.nj.us Application Specific Information: AppInfo@njpines.state.nj.us



Sean W. Earlen Chairman Nancy Wittenberg **Executive Director**

September 23, 2016

Stephen M. Mazur, P.E. South Jersey Transportation Authority P.O. Box 351 Hammonton, NJ 08037

> Re: Application # 1984-0655.031

> > Atlantic City Expressway Bridge No. 20

Egg Harbor Township

Dear Mr. Mazur:

The Commission staff has completed its review of this application for widening of the Atlantic City Expressway Bridge No. 20. Enclosed is a copy of a Public Development Application Report. The Report also includes a Certificate of Appropriateness to address a significant cultural resource. On behalf of the Commission's Executive Director, I am recommending that the Pinelands Commission approve the application with conditions at its October 14, 2016 meeting.

Any interested party may appeal this recommendation in accordance with the appeal procedure attached to this document. If no appeal is received, the Pinelands Commission may either approve the recommendation of the Executive Director or refer the application to the New Jersey Office of Administrative Law for a hearing.

Prior to any development, the applicant shall obtain any other necessary permits and approvals.

Director of Regulatory Programs

Appeal Procedure Enc:

Secretary, Egg Harbor Township Planning Board (via email) c:

Egg Harbor Township Construction Code Official (via email)

Egg Harbor Township Environmental Commission (via email)

Atlantic County Department of Regional Planning and Development (via email)

Michael L. Francis, Ph.D



State of New Jersey

THE PINELANDS COMMISSION PO Box 359 New Lisbon, NJ 08064 (609) 894-7300 www.nj.gov/pinelands

General Information: Info@njpines.state.nj.us Application Specific Information: AppInfo@njpines.state.nj.us



Sean W. Earlen Chairman Nancy Wittenberg Executive Director

PUBLIC DEVELOPMENT APPLICATION REPORT AND CERTIFICATE OF APPROPRIATENESS

September 23, 2016

Stephen M. Mazur, P.E. South Jersey Transportation Authority P.O. Box 351 Hammonton, NJ 08037

Application No.: 1984-0655.031

Atlantic City Expressway Bridge No. 20

Egg Harbor Township

This application proposes widening of the westbound portion of the Atlantic City Expressway Bridge No. 20 in Egg Harbor Township. The existing 120 foot wide bridge will be widened by 8 feet on the westbound side for a distance of 535 linear feet. The application also proposes an approximately 10 foot widening of an existing entrance ramp from the Garden State Parkway (northbound) to the Atlantic City Expressway (westbound) for a distance of approximately 210 linear feet. The applicant has indicated that the proposed development is to accommodate adequate shoulder and lane widths.

STANDARDS

The Commission staff has reviewed the proposed development for consistency with all standards of the Pinelands Comprehensive Management Plan (CMP). The following reviews the CMP standards that are relevant to this application:

Land Use (N.J.A.C. 7:50-5.35)

The proposed development is located in the CMP designated Parkway Overlay District and underlain by a Pinelands Regional Growth Management Area. The Parkway Overlay District permits the improvement of existing interchanges provided they will not induce changes in the location, pattern or intensity of land use which would be inconsistent with the Pinelands land use program The proposed development will not induce changes in the location, pattern or intensity of land use which would be inconsistent with the Pinelands land use program. The proposed development is a permitted land use in the Parkway Overlay District.

Vegetation Management Standards (N.J.A.C. 7:50-6.23 & 6.26)

The proposed development will be located within maintained grassed, paved and forested areas. The

proposed development will result in the disturbance of 0.45 acres of forested lands. The proposed clearing and soil disturbance is limited to that which is necessary to accommodate the proposed development.

The Landscaping and Revegetation guidelines of the CMP recommend the use of grasses that are tolerant of droughty, nutrient poor conditions. To stabilize disturbed areas, the applicant proposes to utilize grass species which meet that recommendation.

Stormwater Management Standards (N.J.A.C.7:50-6.84(a)6)

The proposed development is consistent with the CMP stormwater management standards. To meet the stormwater management standards, the applicant will be constructing a stormwater infiltration basin.

Cultural Resource Standards (N.J.A.C. 7:50-6.151)

The proposed development is located in the National Register of Historic Places (NRHP) eligible Garden State Parkway Historic District. This historic district was previously determined to be eligible for the NRHP by the New Jersey Historic Preservation Office (SHPO). Based upon this SHPO determination, the Commission previously concluded that the Garden State Parkway is historically significant and is therefore eligible for Pinelands Designation in accordance with the provisions of the CMP (N.J.A.C. 7:50-6.154).

The CMP (N.J.A.C. 7:50-6.156) requires that a Certificate of Appropriateness be issued by the Commission that identifies the required treatment of significant cultural resources from among three alternatives:

- preservation of the resource in place, if possible;
- preservation of the resource at another location, if preservation in place is not possible; or
- recordation.

The Commission staff has determined that preservation in place is the appropriate treatment for the historically significant resource. The CMP (N.J.A.C. 7:50-6.156(c)3.i.) requires that the proposed design and treatment of the significant cultural resource be performed in accordance with the Secretary of the Interior's Standards and Guidelines for Archeological and Historic Preservation. The proposed design must not detract or conflict with the qualities that make the Garden State Parkway Historic District eligible for the NRHP and Pinelands Designation.

PUBLIC COMMENT

The applicant has provided the requisite public notice. Newspaper public notice was completed on March 23, 2016. The application was designated as complete on the Commission's website on August 24, 2016. The Commission's public comment period closed on September 9, 2016. No public comment was submitted to the Commission regarding this application.

CONDITIONS

1. Except as modified by the below conditions, the proposed development shall adhere to the plan, consisting of 13 sheets, prepared by STV Inc. and dated as follows:

Sheets 1, 39-43, 45, 54 & 56 dated April 2016 Sheets 44 & 55 dated April 2016; revised June 27, 2016 Sheet 57 dated April 2016; revised September 9, 2016

- 2. Disposal of any construction debris or excess fill may only occur at an appropriately licensed facility.
- 3. Any proposed revegetation shall adhere to the "Vegetation" standards of the CMP. Where appropriate, the applicant is encouraged to utilize the following Pinelands native grasses for revegetation: Switch grass, Little bluestem and Broom-sedge.
- 4. Prior to any development, the applicant shall obtain any other necessary permits and approvals.
- 5. The design of the proposed bridge improvement must conform to the conditions specified in the Secretary of the Interior's Standards and Guidelines for Archeological and Historic Preservation. Prior to undertaking the proposed development, the design of the bridge improvement must be submitted to, and approved by, the Commission staff.

CONCLUSION

As the proposed development conforms to the standards set forth in N.J.A.C. 7:50-4.57, it is recommended that the Pinelands Commission **APPROVE** the proposed development subject to the above conditions.



State of New Jersey

THE PINELANDS COMMISSION PO Box 359 New Lisbon, NJ 08064 (609) 894-7300 www.nj.gov/pinelands

General Information: Info@njpines.state.nj.us Application Specific Information: AppInfo@njpines.state.nj.us



Sean W. Earlen Chairman Nancy Wittenberg Executive Director

PINELANDS COMMISSION APPEAL PROCEDURE

The Pinelands Comprehensive Management Plan (N.J.A.C. 7:50-4.91) provides an interested party the right to appeal any determination made the by Executive Director to the Commission in accordance with N.J.A.C. 7:50-4.91. An interested party is someone who has a specific property interest sufficient to require a hearing on constitutional or statutory grounds. Only appeal requests submitted by someone meeting the definition of an interested party will be transmitted to the New Jersey Office of Administrative Law for a hearing. Any such appeal must be made in writing to the Commission and received at the Commission office no later than 5:00 PM on October 13, 2016. The appeal must include the following information:

- 1. the name and address of the person requesting the appeal;
- 2. the application number;
- 3. the date on which the determination to be appealed was made;
- 4. a brief statement of the basis for the appeal; and
- 5. a certificate of service (a notarized statement) indicating that service of the notice has been made, by certified mail, on the clerk of the county, municipal planning board and environmental commission with jurisdiction over the property which is subject of this decision.

Within 15 days following receipt of a notice of valid appeal, the Executive Director shall initiate the procedures for assignment of an Administrative Law Judge to preside at the hearing pursuant to the Administrative Procedures Act, N.J.S.A. 52:14B-1 et seq., and the procedures established by the Office of Administrative Law. The time, date and location of such hearing shall be designated by the Office of Administrative Law.



RESOLUTION OF THE NEW JERSEY PINELANDS COMMISSION

NO. PC4-16-

TITLE:

Approving With Conditions Applications for Public Development (Application Numbers 1983-

moves and Commissioner

5837.061, 1988-0470.013 & 1993-1180.004)

onhave Commissioner seconds the motion that:

> WHEREAS, the Pinelands Commission has reviewed the Public Development Application Report and the recommendation of the Executive Director that the following applications for Public Development be approved with conditions:

1983-5837.061

Applicant:

South Jersey Transportation Authority

Municipality:

Galloway Township

Management Area:

Pinelands Military/Federal Installation Area

Date of Report:

September 23, 2016

Proposed Development:

Reconstruction of an existing runway blast pad and associated

grading;

1988-0470.013

Applicant:

Borough of Medford Lakes

Municipality:

Borough of Medford Lakes

Management Area:

Pinelands Regional Growth Area

Date of Report:

September 23, 2016

Proposed Development:

Reconstruction of the Lake Mishe Mokwa Dam; and

1993-1180.004

Applicant:

Hamilton Township

Municipality:

Hamilton Township

Management Area:

Pinelands Rural Development Area

Date of Report:

September 23, 2016

Proposed Development:

Construction of a 1,500 square foot concession building, a pedestrian path and the expansion of an existing parking lot.

WHEREAS, no request for a hearing before the Office of Administrative Law concerning the Executive Director's recommendation has been received for any of these applications; and

WHEREAS, the Pinelands Commission hereby adopts the Conclusion of the Executive Director for each of the proposed developments; and

WHEREAS, the Pinelands Commission hereby determines that each of the proposed public developments conform to the standards for approving an application for public development set forth in N.J.A.C. 7:50-4.57 if the conditions recommended by the Executive Director are imposed; and

WHEREAS, pursuant to N.J.S.A. 13A-5h, no action authorized by the Commission shall have force or effect until ten (10) days, Saturdays, Sundays and public holidays excepted, after a copy of the minutes of the meeting of the Commission has been delivered to the Governor for review, unless prior to expiration of the review period and Governor shall approve same, in which case the action shall become effective upon such approval.

NOW, THEREFORE BE IT RESOLVED that Application Numbers 1983-5837.061, 1988-0470.013 & 1993-1180.004 for public development are hereby approved subject to the conditions recommended by the Executive Director.

Record of Commission Votes

A/R* NP ΝP AYE NAY McGlinchey DiBello Ashmun Prickett Galletta Avery Quinn Jannarone Barr Rohan Green Lloyd

Chila * A = Abstained / R = Recused

Brown

Adopted at a meeting of the Pinelands Commission

Lohbauer

Naney Wittenberg

Executive Director

Sean W. Earlen

Earlen

Date:

Chairman

AYE NAY NP A/R*



Chris Christie Governor Kim Guadagno

Lt. Governor

State of New Jersey

THE PINELANDS COMMISSION PO Box 359 NEW LISBON, NJ 08064 (609) 894-7300 www.nj.gov/pinelands

Sean W. Earlen Chairman Nancy Wittenberg **Executive Director**

General Information: Info@njpines.state.nj.us Application Specific Information: AppInfo@njpines.state.nj.us

September 23, 2016

Tim Kroll South Jersey Transportation Authority P.O. Box 351 Hammonton, NJ 08037

> Re: Application # 1983-5837.061

> > Block 516, Lot 13.01 Galloway Township

Dear Mr. Kroll:

The Commission staff has completed its review of this application for reconstruction of an existing runway blast pad and associated grading at the Atlantic City International Airport. A blast pad is a paved area that protects the end of the runway from erosion by protecting the soil from being exposed to the blast of jet engines.

Enclosed is a copy of a Public Development Application Report. On behalf of the Commission's Executive Director, I am recommending that the Pinelands Commission approve the application with conditions at its October 14, 2016 meeting.

Any interested party may appeal this recommendation in accordance with the appeal procedure attached to this document. If no appeal is received, the Pinelands Commission may either approve the recommendation of the Executive Director or refer the application to the New Jersey Office of Administrative Law for a hearing.

Prior to any development, the applicant shall obtain any other necessary permits and approvals.

Director of Regulatory Programs

Appeal Procedure Enc:

Secretary, Galloway Township Planning Board (via email) c:

Galloway Township Construction Code Official (via email)

Galloway Township Environmental Commission (via email)

Atlantic County Department of Regional Planning and Development (via email)

Gilberto R. Bosque (via email)

The Pinelands -- Our Country's First National Reserve New Jersey Is An Equal Opportunity Employer - Printed on Recycled and Recyclable Paper



State of New Jersey

THE PINELANDS COMMISSION PO Box 359 New Lisbon, NJ 08064 (609) 894-7300 www.nj.gov/pinelands

General Information: Info@njpines.state.nj.us Application Specific Information: AppInfo@njpines.state.nj.us



Sean W. Earlen Chairman Nancy Wittenberg Executive Director

PUBLIC DEVELOPMENT APPLICATION REPORT

September 23, 2016

Tim Kroll South Jersey Transportation Authority P.O. Box 351 Hammonton, NJ 08037

Application No.: 1983-5837.061

Atlantic City International Airport

Block 516, Lot 13.01 Galloway Township

This application proposes reconstruction of an existing runway blast pad and associated grading on the above referenced 831 acre parcel in Galloway Township. The Atlantic City International Airport (Airport) is located on the parcel. A blast pad is a paved area that protects the end of the runway from erosion by protecting the soil from being exposed to the blast of jet engines.

The applicant proposes to remove an existing 50,000 square foot blast pad located at the northern end of Runway 4-22 and construct a 40,000 square foot blast pad in the same location. The application also proposes to grade approximately 3.5 acres immediately surrounding the blast pad to comply with current Federal Aviation Administration (FAA) grading requirements.

In 2004, the Commission entered into a Memorandum of Agreement (MOA) with the South Jersey Transportation Authority (SJTA) to facilitate the review of specific development projects at the Airport. To address the impacts of those specific development projects on critical habitat to Upland sandpiper and Grasshopper sparrow, the SJTA agreed to develop a Grassland Conservation and Management Plan. That Plan included the creation of a 290 acre Grassland Conservation and Management Area. The reconstructed blast pad and associated grading were not subject of the MOA and are not located within the 290 acre Grassland Conservation and Management Area.

STANDARDS

The Commission staff has reviewed the proposed development for consistency with all standards of the Pinelands Comprehensive Management Plan (CMP). The following reviews the CMP standards that are relevant to this application:

Land Use (N.J.A.C. 7:50-5.29(a))

The proposed development is located in a Pinelands Military and Federal Installation Area. The CMP

permits any use associated with the function of the Federal Installation in a Military and Federal Installation Area provided that the proposed development will be located in that portion of the installation located within the Pinelands Protection Area and no development is proposed in the Pinelands Preservation Area District or a Pinelands Forest Area. The proposed development meets these requirements and is a permitted land use in a Pinelands Military and Federal Installation Area.

Vegetation Management Standards (N.J.A.C. 7:50-6.23 & 6.26)

The proposed development will be located within existing paved and grassed areas. The proposed soil disturbance is limited to that which is necessary to accommodate the proposed development.

The Landscaping and Revegetation guidelines of the CMP recommend the use of grasses that are tolerant of droughty, nutrient poor conditions. To stabilize disturbed areas, the applicant proposes to utilize a seed mixture which meets that recommendation.

Threatened and Endangered Species Standards (N.J.A.C. 7:50-6.33)

A September 2003 Final Environmental Impact Statement prepared by the FAA for the Atlantic City International Airport identified approximately 728 acres of critical habitat for Upland sandpiper at the Airport. Upland sandpiper typically arrive at the Airport in mid-April to early May and proceed to nest and rear broods through July 31. Upland sandpiper utilize extensive, open tracts of grassland habitat containing a mixture of short grass areas for feeding and courtship interspersed with taller grasses for nesting and brood cover. The proposed reconstructed blast pad and associated grading will be located in identified feeding and courtship habitat.

The proposed reconstructed blast pad and associate grading is located within the existing aircraft movement area. The Airport performs seasonal mowing in the aircraft movement area to maintain short grass. This mowing is intended to discourage bird activity, including nesting of Upland sandpiper, in the aircraft movement area. The mowing regime maintains the grass at a height of five inches or less.

To protect Upland sandpiper, the application proposes to install fencing around the project area. Prior to the start of any development, all grasses within the project area will be mowed and maintained at a height of five inches or less between April 1st and September 30th of the year in which proposed development will occur. This mowing regime will discourage Upland sandpiper from nesting within the project area. Upon completion of the proposed blast pad reconstruction and associated grading, the area will be revegetated with native grass species.

Based on the proposed plan and with the conditions recommended below, the proposed development has been designed to avoid irreversible adverse impacts on habitat critical to the survival of the local population of Upland sandpiper.

PUBLIC COMMENT

The applicant has provided the requisite public notice. Newspaper public notice was completed on June 11, 2016. The application was designated as complete on the Commission's website on August 25, 2016. The Commission's public comment period closed on September 9, 2016. No public comment was submitted to the Commission regarding this application.

CONDITIONS

1. Except as modified by the below conditions, the proposed development shall adhere to the plan, consisting of 30 sheets, prepared by South Jersey Transportation Authority and dated as follows:

Sheets 1-4, 6-10, 12-20 & 22-30 - May 25, 2016 Sheet 5 - August 18, 2016 Sheets 11 & 21 - May 25, 2016; revised to August 19, 2016

- 2. Disposal of any construction debris or excess fill may only occur at an appropriately licensed facility.
- 3. Prior to any development, the applicant shall obtain any other necessary permits and approvals.
- 4. The applicant shall maintain all grasslands within the project area at a height of five inches or less between April 1st and September 30th of any year in which the proposed development will occur.
- 5. Prior to development, the applicant shall install fencing along the boundary of the project area and shall maintain fencing until all development has been completed and the area has been revegetated and stabilized.

CONCLUSION

As the proposed development conforms to the standards set forth in N.J.A.C. 7:50-4.57, it is recommended that the Pinelands Commission **APPROVE** the proposed development subject to the above conditions.



State of New Jersey

THE PINELANDS COMMISSION PO Box 359 New Lisbon, NJ 08064 (609) 894-7300 www.nj.gov/pinelands

General Information: Info@njpines.state.nj.us Application Specific Information: AppInfo@njpines.state.nj.us



Sean W. Earlen Chairman Nancy Wittenberg Executive Director

PINELANDS COMMISSION APPEAL PROCEDURE

The Pinelands Comprehensive Management Plan (N.J.A.C. 7:50-4.91) provides an interested party the right to appeal any determination made the by Executive Director to the Commission in accordance with N.J.A.C. 7:50-4.91. An interested party is someone who has a specific property interest sufficient to require a hearing on constitutional or statutory grounds. Only appeal requests submitted by someone meeting the definition of an interested party will be transmitted to the New Jersey Office of Administrative Law for a hearing. Any such appeal must be made in writing to the Commission and received at the Commission office no later than 5:00 PM on October 13, 2016. The appeal must include the following information:

- 1. the name and address of the person requesting the appeal;
- 2. the application number;
- 3. the date on which the determination to be appealed was made;
- 4. a brief statement of the basis for the appeal; and
- 5. a certificate of service (a notarized statement) indicating that service of the notice has been made, by certified mail, on the clerk of the county, municipal planning board and environmental commission with jurisdiction over the property which is subject of this decision.

Within 15 days following receipt of a notice of valid appeal, the Executive Director shall initiate the procedures for assignment of an Administrative Law Judge to preside at the hearing pursuant to the Administrative Procedures Act, N.J.S.A. 52:14B-1 et seq., and the procedures established by the Office of Administrative Law. The time, date and location of such hearing shall be designated by the Office of Administrative Law.



State of New Jersey

THE PINELANDS COMMISSION PO Box 359 New Lisbon, NJ 08064 (609) 894-7300 www.nj.gov/pinelands

General Information: Info@njpines.state.nj.us Application Specific Information: AppInfo@njpines.state.nj.us



Sean W. Earlen Chairman Nancy Wittenberg Executive Director

September 23, 2016

Julie L. Horner-Keizer, Manager Borough of Medford Lakes 1 Cabin Circle Medford Lakes, NJ 08055

Re: Application # 1988-0470.013

Hiawatha Trail Block 40009, Lot 1 Block 40010, Lot 1

Borough of Medford Lakes

Dear Ms. Horner-Keizer:

The Commission staff has completed its review of this application for reconstruction of the Lake Mishe Mokwa Dam. Enclosed is a copy of a Public Development Application Report. On behalf of the Commission's Executive Director, I am recommending that the Pinelands Commission approve the application with conditions at its October 14, 2016 meeting.

Any interested party may appeal this recommendation in accordance with the appeal procedure attached to this document. If no appeal is received, the Pinelands Commission may either approve the recommendation of the Executive Director or refer the application to the New Jersey Office of Administrative Law for a hearing.

Prior to any development, the applicant shall obtain any other necessary permits and approvals.

Sincerely

Charles M. Horner, P.P.

Director of Regulatory Programs

Enc: Appeal Procedure

c: Secretary, Borough of Medford Lakes Planning Board (via email)

Borough of Medford Lakes Construction Code Official (via email)

Borough of Medford Lakes Environmental Commission (via email)

Secretary, Burlington County Planning Board (via email)

C. Jeremy Noll, PE



State of New Jersey

THE PINELANDS COMMISSION PO Box 359 New Lisbon, NJ 08064 (609) 894-7300 www.nj.gov/pinelands

General Information: Info@njpines.state.nj.us Application Specific Information: AppInfo@njpines.state.nj.us



Sean W. Earlen Chairman Nancy Wittenberg Executive Director

PUBLIC DEVELOPMENT APPLICATION REPORT

September 23, 2016

Julie L. Horner-Keizer, Manager Borough of Medford Lakes 1 Cabin Circle Medford Lakes, NJ 08055

Application No.: 1988-0470.013

Block 40009, Lot 1 Block 40010, Lot 1 Hiawatha Trail

Borough of Medford Lakes

This application proposes reconstruction of the Lake Mishe Mokwa Dam within the Hiawatha Trail right-of-way and on the above referenced 20 acre parcel in the Borough of Medford Lakes.

The proposed development includes the regrading of the slope of the dam and installation of approximately 2,200 square feet of turf reinforcement matrix (matting) on the eastern and western slopes of the dam.

STANDARDS

The Commission staff has reviewed the proposed development for consistency with all standards of the Pinelands Comprehensive Management Plan (CMP). The following reviews the CMP standards that are relevant to this application:

Land Use (N.J.A.C. 7:50-5.28)

The proposed development is located in a Pinelands Regional Growth Area. The proposed development is a permitted land use in a Regional Growth Area.

Wetlands Protection Standards (N.J.A.C. 7:50-6.6, 6.13 & 6.14)

There are wetlands located within the project area. The CMP prohibits most development in wetlands and requires a buffer of up to 300 feet to wetlands.

The dam reconstruction will be partially located in wetlands and the required buffer to wetlands. The proposed development will result in disturbance of approximately 0.012 acres of wetlands. The CMP permits linear improvements, such as dams, in wetlands and the required buffer to wetlands provided an applicant demonstrates that certain conditions are met. The applicant has demonstrated that there is no

feasible alternative for the proposed development that does not involve development in wetlands and the required buffer to wetlands or that will result in a less significant adverse impact to wetlands. In addition, the proposed development will not result in a substantial impairment of the resources of the Pinelands. With the conditions recommended below, all practical measures will be taken to mitigate the impact on wetlands and the required buffer to wetlands. The applicant has indicated that the proposed dam reconstruction is necessary to comply with the New Jersey Department of Environmental Protection, Bureau of Dam Safety standards. The applicant has demonstrated that the need for the proposed development overrides the importance of protecting the concerned wetlands.

Vegetation Management Standards (N.J.A.C. 7:50-6.23 & 6.26)

The proposed development will be located within open water, developed lands and grassed areas. The proposed clearing and soil disturbance is limited to that which is necessary to accommodate the proposed development.

The Landscaping and Revegetation guidelines of the CMP recommend the use of grasses that are tolerant of droughty, nutrient poor conditions. The applicant proposes to utilize a seed mixture which meets that recommendation.

PUBLIC COMMENT

The CMP defines the proposed development as "minor" development. The CMP does not require public notice for minor public development applications. The application was designated as complete on the Commission's website on August 12, 2016. The Commission's public comment period closed on September 9, 2016. No public comment was submitted to the Commission regarding this application.

CONDITIONS

- 1. Except as modified by the below conditions, the proposed development shall adhere to the plan, consisting of two sheets, prepared by Environmental Resolutions, Inc., both sheets dated April 13, 2016 and revised to July 27, 2016.
- 2. Disposal of any construction debris or excess fill may only occur at an appropriately licensed facility.
- 3. Any proposed revegetation shall adhere to the "Vegetation" standards of the CMP. Where appropriate, the applicant is encouraged to utilize the following Pinelands native grasses for revegetation: Switch grass, Little bluestem and Broom-sedge.
- 4. Prior to any development, the applicant shall obtain any other necessary permits and approvals.
- 5. Prior to the construction of any portion of the proposed development which will result in the disturbance of any wetland area, a Freshwater Wetland Permit shall be obtained pursuant to the New Jersey Freshwater Wetlands Protection Act.
- 6. Appropriate measures shall be taken during construction to preclude sedimentation from entering wetlands and shall be maintained in place until all development has been completed and the area has been stabilized.

CONCLUSION

As the proposed development conforms to the standards set forth in N.J.A.C. 7:50-4.57, it is recommended that the Pinelands Commission **APPROVE** the proposed development subject to the above conditions.



State of New Jersey

THE PINELANDS COMMISSION PO Box 359 New Lisbon, NJ 08064 (609) 894-7300 www.nj.gov/pinelands

General Information: Info@njpines.state.nj.us Application Specific Information: AppInfo@njpines.state.nj.us



Sean W. Earlen Chairman Nancy Wittenberg Executive Director

PINELANDS COMMISSION APPEAL PROCEDURE

The Pinelands Comprehensive Management Plan (N.J.A.C. 7:50-4.91) provides an interested party the right to appeal any determination made the by Executive Director to the Commission in accordance with N.J.A.C. 7:50-4.91. An interested party is someone who has a specific property interest sufficient to require a hearing on constitutional or statutory grounds. Only appeal requests submitted by someone meeting the definition of an interested party will be transmitted to the New Jersey Office of Administrative Law for a hearing. Any such appeal must be made in writing to the Commission and received at the Commission office no later than 5:00 PM on October 13, 2016. The appeal must include the following information:

- 1. the name and address of the person requesting the appeal;
- 2. the application number;
- 3. the date on which the determination to be appealed was made;
- 4. a brief statement of the basis for the appeal; and
- 5. a certificate of service (a notarized statement) indicating that service of the notice has been made, by certified mail, on the clerk of the county, municipal planning board and environmental commission with jurisdiction over the property which is subject of this decision.

Within 15 days following receipt of a notice of valid appeal, the Executive Director shall initiate the procedures for assignment of an Administrative Law Judge to preside at the hearing pursuant to the Administrative Procedures Act, N.J.S.A. 52:14B-1 et seq., and the procedures established by the Office of Administrative Law. The time, date and location of such hearing shall be designated by the Office of Administrative Law.



State of New Jersey

THE PINELANDS COMMISSION PO Box 359 New Lisbon, NJ 08064 (609) 894-7300 www.nj.gov/pinelands

General Information: Info@njpines.state.nj.us Application Specific Information: AppInfo@njpines.state.nj.us



Sean W. Earlen Chairman Nancy Wittenberg Executive Director

September 23, 2016

Michael S. Jacobs, Administrator Hamilton Township 6101 Thirteenth Street Mays Landing, NJ 08330

Re: Application # 1993-1180.004

Block 1141, Lot 12 Hamilton Township

Dear Mr. Jacobs:

The Commission staff has completed its review of this application for construction of a 1,500 square foot concession building, a pedestrian path and the expansion of an existing parking lot. The Liepe Tract Recreational Complex is located on the parcel. Enclosed is a copy of a Public Development Application Report. On behalf of the Commission's Executive Director, I am recommending that the Pinelands Commission approve the application with conditions at its October 14, 2016 meeting.

Any interested party may appeal this recommendation in accordance with the appeal procedure attached to this document. If no appeal is received, the Pinelands Commission may either approve the recommendation of the Executive Director or refer the application to the New Jersey Office of Administrative Law for a hearing.

Prior to any development, the applicant shall obtain any other necessary permits and approvals.

Sincerely

Charles M. Horner, P.P.

Director of Regulatory Programs

Enc: Appeal Procedure

c: Secretary, Hamilton Township Planning Board (via email)

Hamilton Township Construction Code Official (via email)

Atlantic County Department of Regional Planning and Development (via email)

Atlantic County Division of Public Health (via email)

Robert J. Smith III, Remington, Vernick & Walberg Engineers



State of New Jersey

THE PINELANDS COMMISSION PO Box 359 New Lisbon, NJ 08064 (609) 894-7300 www.nj.gov/pinelands

General Information: Info@njpines.state.nj.us Application Specific Information: AppInfo@njpines.state.nj.us



Sean W. Earlen Chairman Nancy Wittenberg Executive Director

PUBLIC DEVELOPMENT APPLICATION REPORT

September 23, 2016

Michael S. Jacobs, Administrator Hamilton Township 6101 Thirteenth Street Mays Landing, NJ 08330

Application No.: 1993-1180.004

Block 1141, Lot 12 Hamilton Township

This application proposes construction of a 1,500 square foot concession building, a 4,000 linear foot pedestrian path and the expansion of an existing parking lot located on the above referenced 60 acre parcel in Hamilton Township. The Liepe Tract Recreation Complex, including an existing 153 space parking lot, is located on the parcel. The proposed parking lot expansion will add 146 spaces to the existing parking lot.

STANDARDS

The Commission staff has reviewed the proposed development for consistency with all standards of the Pinelands Comprehensive Management Plan (CMP). The following reviews the CMP standards that are relevant to this application:

Land Use (N.J.A.C. 7:50-5.26(b)11)

The parcel is located in a Pinelands Rural Development Area. The proposed development is a permitted land use in a Pinelands Rural Development Area.

Vegetation Management (N.J.A.C. 7:50-6.23 & 6.26)

The proposed development will be located within maintained grass areas and on an existing parking lot. The proposed soil disturbance is limited to that which is necessary to accommodate the proposed development.

The Landscaping and Revegetation guidelines of the CMP recommend the use of grasses that are tolerant of droughty, nutrient poor conditions. To stabilize disturbed areas, the applicant proposes to utilize grass species which meet that recommendation.

Threatened and Endangered Species Standards (N.J.A.C. 7:50-6.33)

In 1999, the Commission approved an application for the construction of recreational improvements on the concerned parcel (App. No. 93-1180.01). A threatened and endangered species survey, required as part of App. No. 93-1180.01, concluded that Grasshopper sparrows (*Ammodramus savannarum*), a threatened bird species, were breeding on the parcel. Commission approval of App. No. 93-1180.01 was conditioned upon, prior to any future development of the parcel, the applicant completing an analysis for breeding habitat critical to Grasshopper Sparrows found on the parcel and a management plan designed to prevent an irreversible impact to habitat critical to the local population of Grasshopper sparrows.

In 2003, an application was approved by the Commission for additional recreational improvements at the Leipe Tract Recreational Complex (App. No. 93-1180.03). As a condition of Commission approval of App. No. 93-1180.03, the applicant was required to adhere to the recommendations contained in a "Management Plan for Grasshopper Sparrow on the Leipe Tract, Hamilton Township, Atlantic County, New Jersey," prepared by Wander Ecological Consultants and dated May 1, 2003.

As part of App. No. 93-1180.003, the applicant proposed to set aside 20 acres of the 60 acre Leipe Tract Recreational Complex parcel and to manage that 20 acres to maintain habitat for the Grasshopper sparrows in accordance with the submitted Management Plan. The Management Plan proposed to remove the then existing dense herbaceous cover from the concerned 20 acres and sparsely seed the 20 acres with several species of native, warm-season grasses to provide for breeding and nesting areas. After the 20 acres of grassland were established, the application proposed that it be maintained in the grassland stage. Periodic mowing was required with each 10 acre section of the 20 acres mowed every 2-3 years with removal of the cuttings. Mowing was not to occur during the Grasshopper sparrow breeding and nesting season.

A survey conducted in 2012 confirmed the continued presence of Grasshopper sparrows on the parcel.

The Commission staff has site inspected the 20 acres of the Leipe Tract Recreational Complex parcel required to be managed and maintained as habitat for the Grasshopper sparrows. Based upon that site inspection, it was confirmed that the 20 acres continues to be maintained in accordance with the "Management Plan for Grasshopper Sparrow on the Leipe Tract, Hamilton Township, Atlantic County, New Jersey," prepared by Wander Ecological Consultants and dated May 1, 2003.

No development is proposed in the 20 acre portion of the Leipe Tract Recreational Complex parcel required to be managed and maintained as habitat for the Grasshopper sparrows. The applicant has demonstrated that the proposed development will not result in an irreversible adverse impact to habitat critical to the local population of Grasshopper sparrow.

Water Quality Standard (N.J.A.C. 7:50-6.83)

The proposed concession building will be serviced by a proposed on-site septic system. The applicant has demonstrated that the existing and proposed development will be consistent with the groundwater quality (septic dilution) standard of the Hamilton Township land use ordinance and the CMP.

Stormwater Management Standards (N.J.A.C.7:50-6.84(a)6)

The proposed development is consistent with the CMP stormwater management standards. To meet the stormwater management standards, the applicant proposes an underground stormwater infiltration

facility.

PUBLIC COMMENT

This applicant has provided the requisite public notice. Notice to required land owners within 200 feet of the above referenced parcel was completed on August 10, 2016. Newspaper public notice was completed on August 10, 2016. The application was designated as complete on the Commission's website on August 12, 2016. The Commission's public comment period closed on September 9, 2016. No public comment was submitted to the Commission regarding this application.

CONDITIONS

- 1. Except as modified by the below conditions, the proposed development shall adhere to the plan, consisting of 9 sheets, prepared by Remington, Vernick and Walberg Engineers and dated March 15, 2015 and revised to July 14, 2016.
- 2. Disposal of any construction debris or excess fill may only occur at an appropriately licensed facility.
- 3. Any proposed revegetation shall adhere to the "Vegetation" standards of the CMP. Where appropriate, the applicant is encouraged to utilize the following Pinelands native grasses for revegetation: Switch grass, Little bluestem and Broom-sedge.
- 4. Prior to any development, the applicant shall obtain any other necessary permits and approvals.
- 5. The proposed septic system shall be located where the seasonal high water table is at least five feet below the natural ground surface.
- 6. The applicant shall continue to adhere to recommendations of the "Management Plan for Grasshopper Sparrow on the Leipe Tract, Hamilton Township, Atlantic County, New Jersey," prepared by Wander Ecological Consultants and dated May 1, 2003.

CONCLUSION

As the proposed development conforms to the standards set forth in N.J.A.C. 7:50-4.57, it is recommended that the Pinelands Commission **APPROVE** the proposed development subject to the above conditions.



State of New Jersey

THE PINELANDS COMMISSION PO Box 359 New Lisbon, NJ 08064 (609) 894-7300 www.nj.gov/pinelands

General Information: Info@njpines.state.nj.us Application Specific Information: AppInfo@njpines.state.nj.us



Sean W. Earlen Chairman Nancy Wittenberg Executive Director

PINELANDS COMMISSION APPEAL PROCEDURE

The Pinelands Comprehensive Management Plan (N.J.A.C. 7:50-4.91) provides an interested party the right to appeal any determination made the by Executive Director to the Commission in accordance with N.J.A.C. 7:50-4.91. An interested party is someone who has a specific property interest sufficient to require a hearing on constitutional or statutory grounds. Only appeal requests submitted by someone meeting the definition of an interested party will be transmitted to the New Jersey Office of Administrative Law for a hearing. Any such appeal must be made in writing to the Commission and received at the Commission office no later than 5:00 PM on October 13, 2016. The appeal must include the following information:

- 1. the name and address of the person requesting the appeal;
- 2. the application number;
- 3. the date on which the determination to be appealed was made;
- 4. a brief statement of the basis for the appeal; and
- 5. a certificate of service (a notarized statement) indicating that service of the notice has been made, by certified mail, on the clerk of the county, municipal planning board and environmental commission with jurisdiction over the property which is subject of this decision.

Within 15 days following receipt of a notice of valid appeal, the Executive Director shall initiate the procedures for assignment of an Administrative Law Judge to preside at the hearing pursuant to the Administrative Procedures Act, N.J.S.A. 52:14B-1 et seq., and the procedures established by the Office of Administrative Law. The time, date and location of such hearing shall be designated by the Office of Administrative Law.



RESOLUTION OF THE NEW JERSEY PINELANDS COMMISSION

NO. PC4-16-

TITLE:

Approving With Conditions Applications for Public Development (Application Numbers 1988-

0706.017 & 2016-0087.001)

Commissioner

moves and Commissioner

seconds the motion that:

WHEREAS, the Pinelands Commission has reviewed the Public Development Application Report and the recommendation of the Executive Director that the following applications for Public Development be approved with conditions:

1988-0706.017

Applicant:

Town of Hammonton

Municipality:

Town of Hammonton

Management Area:

Pinelands Town

Date of Report:

September 23, 2016

Proposed Development:

Construction of a 2,500 square foot municipal mechanical

building; and

2016-0087.001

Applicant:

Town of Hammonton

Municipality:

Town of Hammonton

Management Area:

Pinelands Town

Date of Report:

September 23, 2016

Proposed Development:

Development of a bicycle path.

WHEREAS, no request for a hearing before the Office of Administrative Law concerning the Executive Director's recommendation has been received for any of these applications; and

WHEREAS, the Pinelands Commission hereby adopts the Conclusion of the Executive Director for each of the proposed developments; and

WHEREAS, the Pinelands Commission hereby determines that each of the proposed public developments conform to the standards for approving an application for public development set forth in N.J.A.C. 7:50-4.57 if the conditions recommended by the Executive Director are imposed; and

WHEREAS, pursuant to N.J.S.A. 13A-5h, no action authorized by the Commission shall have force or effect until ten (10) days, Saturdays, Sundays and public holidays excepted, after a copy of the minutes of the meeting of the Commission has been delivered to the Governor for review, unless prior to expiration of the review period and Governor shall approve same, in which case the action shall become effective upon such approval.

NOW, THEREFORE BE IT RESOLVED that Application Numbers 1988-0706.017 & 2016-0087.001 for public development are hereby approved subject to the conditions recommended by the Executive Director.

Record of Commission Votes

	AYE	NAY	NP	A/R*		AYE	NAY	NP	A/R*		AYE	NAY	NP	A/R*
Ashmun	Z				DiBello	\propto				McGlinchey	ス			
Avery	N				Galletta				R	Prickett	4			
Barr	1				Jannarone	メ				Quinn	X			
Brown			X		Lloyd	~				Rohan Green	X			
Chila	7				Lohbauer	2				Earlen	X			

* A = Abstained / R = Recused

donted at a meeting of the Pinelands Commission

Nancy Wittenberg **Executive Director** Sean W. Earlen

Chairman



State of New Jersey

THE PINELANDS COMMISSION PO Box 359 New Lisbon, NJ 08064 (609) 894-7300 www.nj.gov/pinelands

General Information: Info@njpines.state.nj.us Application Specific Information: AppInfo@njpines.state.nj.us



Sean W. Earlen Chairman Nancy Wittenberg Executive Director

September 23, 2016

Stephen DiDonato, Mayor Town of Hammonton 100 Central Avenue Hammonton, NJ 08037

Re: Application # 1988-0706.017

Block 4204, Lots 8 & 13 - 17

Town of Hammonton

Dear Mayor DiDonato:

The Commission staff has completed its review of this application for construction of a 2,500 square foot municipal mechanical building. Enclosed is a copy of an Amended Public Development Application Report. On behalf of the Commission's Executive Director, I am recommending that the Pinelands Commission approve the application with conditions at its October 14, 2016 meeting.

Any interested party may appeal this recommendation in accordance with the appeal procedure attached to this document. If no appeal is received, the Pinelands Commission may either approve the recommendation of the Executive Director or refer the application to the New Jersey Office of Administrative Law for a hearing.

Prior to any development, the applicant shall obtain any other necessary permits and approvals.

Sincerely

Charles M. Horner, P.P.

Director of Regulatory Programs

Enc: Appeal Procedure

c: Secretary, Town of Hammonton Planning Board (via email)

Town of Hammonton Construction Code Official (via email)

Town of Hammonton Environmental Commission (via email)

Atlantic County Department of Regional Planning and Development (via email)

John Helbig



State of New Jersey

THE PINELANDS COMMISSION
PO Box 359
New Lisbon, NJ 08064
(609) 894-7300
www.nj.gov/pinelands

General Information: Info@njpines.state.nj.us Application Specific Information: AppInfo@njpines.state.nj.us



Sean W. Earlen Chairman Nancy Wittenberg Executive Director

AMENDED PUBLIC DEVELOPMENT APPLICATION REPORT

September 23, 2016

Stephen DiDonato, Mayor Town of Hammonton 100 Central Avenue Hammonton, NJ 08037

Application No.: 1988-0706.017

Block 4204, Lots 8 & 13 - 17

Town of Hammonton

This application proposes construction of a 2,500 square foot municipal mechanical building located on the above referenced 156 acre parcel in the Town of Hammonton.

On February 21, 2014, the Commission approved an application for the construction of an underground recharge system for the infiltration of treated wastewater and a 400 square foot pump station building on the above referenced parcel (App. No. 1987-0706.017). The applicant has amended App. No. 1987-0706.017 to relocate and increase the size of the previously approved pump station building from 400 square feet to 2,500 square feet. The larger pump station building will also accommodate a municipal garage and maintenance function.

STANDARDS

The Commission staff has reviewed the proposed development for consistency with all standards of the Pinelands Comprehensive Management Plan (CMP). The following reviews the CMP standards that are relevant to this application:

Land Use (N.J.A.C. 7:50-5.27(a))

The parcel is located in the Pinelands Town of Hammonton. The proposed development is a permitted land use in a Pinelands Town.

Vegetation Management Standards (N.J.A.C. 7:50-6.23 & 6.26)

The proposed development will be located within existing gravel and maintained grassed areas. The proposed soil disturbance is limited to that which is necessary to accommodate the proposed development.

The Landscaping and Revegetation guidelines of the CMP recommend the use of grasses that are tolerant of droughty, nutrient poor conditions. To stabilize disturbed areas, the applicant proposes to utilize a seed mixture which meets that recommendation.

Stormwater Management Standards (N.J.A.C.7:50-6.84(a)6)

As part of the Commission's prior approval of App. No. 1987-0706.017, the applicant was required to address the CMP stormwater management standards. The CMP does not require an application for the construction of only a 2,500 square foot building to address the CMP stormwater management standards. However, as this application is an amendment of the original application, the applicant is required to address the CMP stormwater management standards for the proposed 2,500 square foot building.

The proposed development is consistent with the CMP stormwater management standards. To meet the stormwater management standards, the applicant will be utilizing approximately 2,000 square feet an existing low area adjacent to the proposed building for stormwater infiltration.

PUBLIC COMMENT

The CMP defines the proposed development as "minor" development. The CMP does not require public notice for minor public development applications. The application was designated as complete on the Commission's website on August 29, 2016. The Commission's public comment period closed on September 9, 2016. No public comment was submitted to the Commission regarding this application.

CONDITIONS

1. Except as modified by the below conditions, the proposed development shall adhere to the plan, consisting of three sheets, prepared by Adams, Rehmann & Heggan Associates, Inc., and dated as follows:

```
Sheets 1 & 2 - July 1, 2016
Sheet 3 - July 1, 2016; revised to August 30, 2016
```

- 2. Disposal of any construction debris or excess fill may only occur at an appropriately licensed facility.
- 3. Any proposed revegetation shall adhere to the "Vegetation" standards of the CMP. Where appropriate, the applicant is encouraged to utilize the following Pinelands native grasses for revegetation: Switch grass, Little bluestem and Broom-sedge.
- 4. Prior to any development, the applicant shall obtain any other necessary permits and approvals.
- 5. The approximately 2,500 square foot low area proposed to be used for stormwater infiltration shall be maintained in its natural state in perpetuity.

CONCLUSION

As the proposed development conforms to the standards set forth in N.J.A.C. 7:50-4.57, it is recommended that the Pinelands Commission **APPROVE** the proposed development subject to the above conditions.



State of New Jersey

THE PINELANDS COMMISSION PO Box 359 New Lisbon, NJ 08064 (609) 894-7300 www.nj.gov/pinelands

General Information: Info@njpines.state.nj.us Application Specific Information: AppInfo@njpines.state.nj.us



Sean W. Earlen Chairman Nancy Wittenberg Executive Director

PINELANDS COMMISSION APPEAL PROCEDURE

The Pinelands Comprehensive Management Plan (N.J.A.C. 7:50-4.91) provides an interested party the right to appeal any determination made the by Executive Director to the Commission in accordance with N.J.A.C. 7:50-4.91. An interested party is someone who has a specific property interest sufficient to require a hearing on constitutional or statutory grounds. Only appeal requests submitted by someone meeting the definition of an interested party will be transmitted to the New Jersey Office of Administrative Law for a hearing. Any such appeal must be made in writing to the Commission and received at the Commission office no later than 5:00 PM on October 13, 2016. The appeal must include the following information:

- 1. the name and address of the person requesting the appeal;
- 2. the application number;
- 3. the date on which the determination to be appealed was made;
- 4. a brief statement of the basis for the appeal; and
- 5. a certificate of service (a notarized statement) indicating that service of the notice has been made, by certified mail, on the clerk of the county, municipal planning board and environmental commission with jurisdiction over the property which is subject of this decision.

Within 15 days following receipt of a notice of valid appeal, the Executive Director shall initiate the procedures for assignment of an Administrative Law Judge to preside at the hearing pursuant to the Administrative Procedures Act, N.J.S.A. 52:14B-1 et seq., and the procedures established by the Office of Administrative Law. The time, date and location of such hearing shall be designated by the Office of Administrative Law.



Chris Christie Governor Kim Guadagno

Lt. Governor

State of New Jersey

THE PINELANDS COMMISSION PO Box 359 NEW LISBON, NJ 08064 (609) 894-7300 www.nj.gov/pinelands



Sean W. Earlen Chairman Nancy Wittenberg **Executive Director**

General Information: Info@njpines.state.nj.us Application Specific Information: AppInfo@njpines.state.nj.us

September 23, 2016

Stephen DiDonato, Mayor Town of Hammonton 100 Central Avenue Hammonton, NJ 08037

> Re: Application # 2016-0087.001

11th Street right-of-way and an unnamed public right-of-way

Block 3704, Lot 6 Town of Hammonton

Dear Mayor DiDonato:

The Commission staff has completed its review of this application for development of a bicycle path. Enclosed is a copy of a Public Development Application Report. On behalf of the Commission's Executive Director, I am recommending that the Pinelands Commission approve the application with conditions at its October 14, 2016 meeting.

Any interested party may appeal this recommendation in accordance with the appeal procedure attached to this document. If no appeal is received, the Pinelands Commission may either approve the recommendation of the Executive Director or refer the application to the New Jersey Office of Administrative Law for a hearing.

Prior to any development, the applicant shall obtain any other necessary permits and approvals.

Director of Regulatory Programs

Enc: Appeal Procedure

July 11, 2016 Public comment

Secretary, Town of Hammonton Planning Board (via email) c:

Town of Hammonton Construction Code Official (via email)

Town of Hammonton Environmental Commission (via email)

Atlantic County Department of Regional Planning and Development (via email)

The Pinelands -- Our Country's First National Reserve

John Helbig

Lisa Puleo



State of New Jersey

THE PINELANDS COMMISSION
PO Box 359
New Lisbon, NJ 08064
(609) 894-7300
www.nj.gov/pinelands

General Information: Info@njpines.state.nj.us Application Specific Information: AppInfo@njpines.state.nj.us



Sean W. Earlen Chairman Nancy Wittenberg Executive Director

PUBLIC DEVELOPMENT APPLICATION REPORT

September 23, 2016

Stephen DiDonato, Mayor Town of Hammonton 100 Central Avenue Hammonton, NJ 08037

Application No.: 2016-0087.001

11th Street right-of-way and an unnamed public right-of-way

Block 3704, Lot 6 Town of Hammonton

This application proposes development of a 2,047 linear foot long by 10 foot wide bicycle path within the above referenced rights-of-way and on the above referenced 0.61 acre lot in the Town of Hammonton.

STANDARDS

The Commission staff has reviewed the proposed development for consistency with all standards of the Pinelands Comprehensive Management Plan (CMP). The following reviews the CMP standards that are relevant to this application:

Land Use (N.J.A.C. 7:50-5.27(a))

The proposed development is located in the Pinelands Town of Hammonton. The proposed development is a permitted land use in a Pinelands Town Management Area.

Wetlands Standards (N.J.A.C. 7:50-6.13)

There are wetlands located within the project area. The CMP prohibits most development in wetlands and requires a buffer of up to 300 feet to wetlands.

Approximately 500 linear feet of the proposed 2,047 linear foot bicycle path will be located within 300 feet of wetlands. The CMP permits linear improvements, such as bicycle paths, in the buffer to wetlands provided an applicant demonstrates that certain conditions are met. The applicant has demonstrated that there is no feasible alternative for the proposed development that does not involve development in the buffer to wetlands or that will result in a less significant adverse impact to wetlands. In addition, the proposed development will not result in a substantial impairment of the resources of the Pinelands. With the conditions recommended below, all practical measures will be taken to mitigate the impact on the

buffer to wetlands. The applicant has indicated that the proposed bicycle path will improve public safety for bicycle and pedestrian traffic. The applicant has demonstrated that the need for the proposed development overrides the importance of protecting the concerned wetlands.

Vegetation Management Standards (N.J.A.C. 7:50-6.23 & 6.26)

The proposed development will be located in maintained grassed and wooded areas. The proposed development will disturb approximately 1,750 square feet of wooded lands. The proposed clearing and soil disturbance is limited to that which is necessary to accommodate the proposed development.

The Landscaping and Revegetation guidelines of the CMP recommend the use of grasses that are tolerant of droughty, nutrient poor conditions. To stabilize the disturbed areas, the applicant proposes to utilize a seed mixture which meets that recommendation.

Stormwater Management Standards (N.J.A.C.7:50-6.84(a)6)

The proposed development is consistent with the stormwater management standards of the CMP. To meet the stormwater management standards, the applicant proposes to construct two underground stormwater infiltration trenches.

PUBLIC COMMENT

The applicant has provided the requisite public notice. Newspaper public notice was completed on June 29, 2016. The application was designated as complete on the Commission's website on August 30, 2016. The Commission's public comment period closed on September 9, 2016. The Commission received one public written comment regarding this application.

Comment:

The commenter raised concerns about the potential environmental impacts of the proposed bicycle path and the potential for vandalism and littering on private property. The commenter also requests that, in the area where trees will be removed, larger trees be replanted along the bicycle path to distinguish between public and private property.

Staff Response:

The Commission staff appreciates the commenter's interest in the Pinelands. The applicant has demonstrated that the proposed bicycle path meets the environmental standards of the Commission's regulations. The CMP does not contain regulations addressing vandalism and littering. The Commission's regulations do not require that the applicant plant trees for landscaping or specify a minimum tree size that must be planted. The commenter may wish to discuss their concerns regarding vandalism, littering and landscaping with an appropriate municipal official.

CONDITIONS

1. Except as modified by the below conditions, the proposed development shall adhere to the plan, consisting of 14 sheets, prepared by Adams, Rehmann & Heggan and dated as follows:

Sheet1- undated; to revised September 15, 2016

Sheets 2, 4, 5, 8, 9, 11-dated January 2016; revised to June 22, 2016 Sheets 3, 6, 7, 10,12 & 13, dated January 2016; revised to August 11, 2016. Sheet 14-dated January 2016; revised to September 15, 2016

- 2. Disposal of any construction debris or excess fill may only occur at an appropriately licensed facility.
- 3. Any proposed revegetation shall adhere to the "Vegetation" standards of the CMP. Where appropriate, the applicant is encouraged to utilize the following Pinelands native grasses for revegetation: Switch grass, Little bluestem and Broom-sedge.
- 4. Prior to any development, the applicant shall obtain any other necessary permits and approvals.
- 5. Appropriate measures shall be taken during construction to preclude sedimentation from entering wetlands and shall be maintained in place until all development has been completed and the area has been stabilized.

CONCLUSION

As the proposed development conforms to the standards set forth in N.J.A.C. 7:50-4.57, it is recommended that the Pinelands Commission **APPROVE** the proposed development subject to the above conditions.

(7/11/2016) AppInfo - Hammonton Bike Path

Page 1

From: Pete Pumpkin <pete68005@yahoo.com>

To: "AppInfo@njpines.state.nj.us" <AppInfo@njpines.state.nj.us>

Date: 7/11/2016 2:23 PM
Subject: Hammonton Bike Path

7/11/2016 To Whom It May Concern, It has come to my attention that the Town of Hammonton has applied for a permit to develop sidewalk improvements along a 520 LF segment of 11th street and a 1,527 LF paved bike path between 11th St. and Veterans Place. I'm concerned about the environmental implications of creating this new path as well as the potential vandalism that could occur due to the close proximity of the path to private property. Creating a bike path will encourage and allow for more outdoor activities in our town but could potentially cause problems with vandalism and littering for the properties that are within close proximity to this construct. To prevent this from occurring and alleviate the fears of the homeowners of Hammonton, larger trees (i.e. Yews or other privacy hedges) should be planted along the path in order to distinguish the difference between public and private property. This will allow for the properties to maintain their privacy and would also deter acts of vandalism and littering. It would also soften the damage done to the environment from the removal of trees in order to create the path in the first place. I would appreciate any feedback concerning the bike path construction and the maintenance of privacy and safety for homeowners in the immediate area that have been discussed. Sincerely, Lisa Puleo 40 Veterans Place PO Box 292 Hammonton, NJ 08037 (609) 561 0255Block: 3705, Lot: 1



State of New Jersey

THE PINELANDS COMMISSION PO Box 359 New Lisbon, NJ 08064 (609) 894-7300 www.nj.gov/pinelands

General Information: Info@njpines.state.nj.us Application Specific Information: AppInfo@njpines.state.nj.us



Sean W. Earlen Chairman Nancy Wittenberg Executive Director

PINELANDS COMMISSION APPEAL PROCEDURE

The Pinelands Comprehensive Management Plan (N.J.A.C. 7:50-4.91) provides an interested party the right to appeal any determination made the by Executive Director to the Commission in accordance with N.J.A.C. 7:50-4.91. An interested party is someone who has a specific property interest sufficient to require a hearing on constitutional or statutory grounds. Only appeal requests submitted by someone meeting the definition of an interested party will be transmitted to the New Jersey Office of Administrative Law for a hearing. Any such appeal must be made in writing to the Commission and received at the Commission office no later than 5:00 PM on October 13, 2016. Any appeal must include the following information:

- 1. the name and address of the person requesting the appeal;
- 2. the application number;
- 3. the date on which the determination to be appealed was made;
- 4. a brief statement of the basis for the appeal; and
- 5. a certificate of service (a notarized statement) indicating that service of the notice has been made, by certified mail, on the clerk of the county, municipal planning board and environmental commission with jurisdiction over the property which is subject of this decision.

Within 15 days following receipt of a notice of valid appeal, the Executive Director shall initiate the procedures for assignment of an Administrative Law Judge to preside at the hearing pursuant to the Administrative Procedures Act, N.J.S.A. 52:14B-1 et seq., and the procedures established by the Office of Administrative Law. The time, date and location of such hearing shall be designated by the Office of Administrative Law.



RESOLUTION OF THE NEW JERSEY PINELANDS COMMISSION

NO. PC4-1	634						
TITLE:	Approving With 2000-0071.006)	Conditions	an Application	for Public	Development	(Application 1	Vumber

Commissioner seconds the motion that:

WHEREAS, the Pinelands Commission has reviewed the Public Development Application Report and the recommendation of the Executive Director that the following application for Public Development be approved with conditions:

2000-0071.006

Applicant:

Borough of South Toms River

Municipality:
Management Area:

Borough of South Toms River Pinelands Regional Growth Area

Date of Report:

September 23, 2016

Proposed Development:

Change of use of an existing day care center to a municipal

building and the construction of a 10 space parking lot.

moves and Commissioner

WHEREAS, the change of use to a municipal building and the construction of a 10 space parking lot occurred without application to, and approval by, the Commission and constitutes a violation of the application requirements of the Pinelands Comprehensive Management Plan (CMP); and

WHEREAS, the completion of this application is intended to address this violation; and

WHEREAS, no request for a hearing before the Office of Administrative Law concerning the Executive Director's recommendation has been received for this application; and

WHEREAS, the Pinelands Commission hereby adopts the Conclusion of the Executive Director for the proposed development; and

WHEREAS, the Pinelands Commission hereby determines that the proposed public development conforms to the standards for approving an application for public development set forth in N.J.A.C. 7:50-4.57 if the conditions recommended by the Executive Director are imposed; and

WHEREAS, pursuant to N.J.S.A. 13A-5h, no action authorized by the Commission shall have force or effect until ten (10) days, Saturdays, Sundays and public holidays excepted, after a copy of the minutes of the meeting of the Commission has been delivered to the Governor for review, unless prior to expiration of the review period and Governor shall approve same, in which case the action shall become effective upon such approval.

NOW, THEREFORE BE IT RESOLVED that Application Number 2000-0071.006 for public development is hereby approved subject to the conditions recommended by the Executive Director.

Record of Commission Votes

	AYE	NAY	NP	A/R*		AYE	NAY	NP	A/R*		AYE	NAY	NP	A/R*
Ashmun	/X				DiBello	ス				McGlinchey	又			
Avery	X				Galletta	X				Prickett	X			
Barr	7				Jannarone	7				Quinn	X			
Brown			X		Lloyd	メ				Rohan Green	X			
Chila	X				Lohbauer	4				Earlen	又			

* A = Abstained / R = Recused

Adopted at a meeting of the Pinelands Commission

Nancy Wittenberg
Executive Director

Sean W. Earlen

Chairman



NO. PC4-	16	
TITLE:	Approving With Conditi 2000-0071.006)	ons an Application for Public Development (Application Number
		moves and Commissioner
seconas tne	motion that:	
the r		nission has reviewed the Public Development Application Report and tive Director that the following application for Public Development be
	2000-0071.006	
	Applicant: Municipality: Management Area: Date of Report: Proposed Development:	Borough of South Toms River Borough of South Toms River Pinelands Regional Growth Area September 23, 2016 Change of use of an existing day care center to a municipal building and the construction of a 10 space parking lot.
occu appli	rred without application to, ication requirements of the Pi	o a municipal building and the construction of a 10 space parking lot and approval by, the Commission and constitutes a violation of the inelands Comprehensive Management Plan (CMP); and
WIL	EKEAS , the completion of th	is application is intended to address this violation; and
		ring before the Office of Administrative Law concerning the Executive een received for this application; and
	EREAS, the Pinelands Commosed development; and	nission hereby adopts the Conclusion of the Executive Director for the
confe	orms to the standards for ap	nmission hereby determines that the proposed public development proving an application for public development set forth in N.J.A.C. nended by the Executive Director are imposed; and
effec of th expin	et until ten (10) days, Saturda ne meeting of the Commissi	13A-5h, no action authorized by the Commission shall have force or ys, Sundays and public holidays excepted, after a copy of the minutes on has been delivered to the Governor for review, unless prior to d Governor shall approve same, in which case the action shall become
		ESOLVED that Application Number 2000-0071.006 for public subject to the conditions recommended by the Executive Director.

Record of Commission Votes

	AYE	NAY	NP	A/R*		AYE	NAY	NP	A/R*		AYE	NAY	NP	A/R*
Ashmun					DiBello					McGlinchey				
Avery					Galletta					Prickett				
Barr					Jannarone					Quinn				
Brown					Lloyd					Rohan Green				
Chila					Lohbauer					Earlen				

* A = Abstained / R = Recused

Adopted at a meeting of the Finerands Commission	Date.	
Nancy Wittenberg	Sean W. Earlen	
Executive Director	Chairman	



	25		
NO. PC4-16	<u> </u>		

TITLE:

Determining the Eligibility of a Parcel of Land for Acquisition by the Department of Environmental Protection Pursuant to the Limited Practical Use Program

Commissioner	Ashmun	moves and Commissioner Chare
seconds the motio	n that:	<u> </u>

WHEREAS, the Pinelands Commission has reviewed the Findings of Fact, Conclusion and recommendation of the Executive Director that the following parcel is eligible for acquisition under the Limited Practical Use program:

1981-0704.002

Giuseppe Scanga, Block 5903, Lot 4, Mullica Township, 2.55 ac.; Pinelands Village waiver application denied August 12, 2016.

WHEREAS, no request for a hearing before the Office of Administrative Law concerning the Executive Director's recommendation has been received for this parcel; and

WHEREAS, the Pinelands Commission hereby adopts the Findings of Fact and Conclusion of the Executive Director for this parcel; and

WHEREAS, the Pinelands Commission hereby determines that the parcel conforms to the criteria set forth in N.J.A.C. 7:50-9.2 and 9.3 for eligibility for acquisition under the Limited Practical Use program; and

WHEREAS, pursuant to N.J.S.A. 13:18A-5h, no action authorized by the Commission shall have force or effect until ten (10) days, Saturdays, Sundays and public holidays excepted, after a copy of the minutes of the meeting of the Commission has been delivered to the Governor for review, unless prior to expiration of the review period the Governor shall approve same, in which case the action shall become effective upon such approval.

NOW, THEREFORE BE IT RESOLVED that the Pinelands Commission approves the acquisition of the following parcel and authorizes the Executive Director to transmit the name of this property owner to the Department of Environmental Protection for acquisition, provided that the landowner freely agrees to sell his parcel:

1981-0704.002

Giuseppe Scanga, Block 5903, Lot 4, Mullica Township, 2.55 ac.; Pinelands Village waiver application denied August 12, 2016.

Record of Commission Votes

	AYE	NAY	NP	A/R*		AYE	NAY	NP	A/R*		AYE	NAY	NP	A/R*
Ashmun	-				DiBello	X				McGlinchey	V			
Avery	1				Galletta	X				Prickett	\sim			
Barr	又				Jannarone	\mathcal{X}				Quinn	\odot			
Brown			X		Lloyd	X				Rohan Green	X			
Chila	X				Lohbauer	义				Earlen	X			

* A = Abstained / R = Recused

Adopted at a meeting of the Pipelands Commission

Nancy Wittenberg
Executive Director

Sean W. Earlen

Date:

Chairman



ITLE:		_		_	-	of a Parcel imited Pra				-	ition by the De	partm	ent o	f En	vironmer
	oner						mov	es an	d Co	mm	issioner				
conds th	e motion tl	hat:													
reco		on of	the E	xecu	tive I					-	gs of Fact, Con cel is eligible fo				nder the
198	1-0704.002	2			_	canga, Blo er applicat					lica Township, 12, 2016.	2.55	ac.; P	inel	ands
	IEREAS, 1	-				-					istrative Law c	oncer	ning	the I	Executive
	IEREAS, tecutive Dire						by ad	opts t	he Fi	indin	ngs of Fact and	Conc	lusio	n of	the
fort							-				he parcel confo der the Limited				ria set
or e min exp	ffect until to	ten (1) meeti ne rev	0) daying of iew p	ys, Sa the o eriod	aturd Com	ays, Sunda mission ha	ys an s beei	d pub 1 deli	lic h	olida l to t	ed by the Commays excepted, at the Governor for in which case t	fter a or revi	copy lew, u	of th	ie s prior to
the to the	following p	oarcel ent o	and a f Env	autho	rizes	the Execu	tive I	Direct	or to	tran	ommission app smit the name ovided that the	of this	s prop	erty	owner
198	1-0704.002	2			_	canga, Blo er applicat					lica Township, 12, 2016.	2.55	ac.; P	inel	ands
						Record	of Co	mmis	sion	Vot	es				
		AYE	NAY	NP .	A/R*		AYE	NAY	NP	A/R*		AYE	NAY	NP	A/R*
	Ashmun			\rightarrow		DiBello					McGlinchey				
	Avery			\dashv		Galletta	1				Prickett				
	Barr					Jannarone					Quinn				
	Brown					Lloyd					Roban Graan				
	Brown Chila					Lloyd Lohbauer					Rohan Green Earlen				

Sean W. Earlen Chairman

Nancy Wittenberg Executive Director



NO. PC4-16	
TITLE: To Approve the New Jersey Pinelands Commission's 2015 Annual	Report
Commissioner moves and Commissioner seconds the motion that:	Garletta

WHEREAS, in September 2006, then Governor Corzine issued Executive Order #37; and

WHEREAS, Executive Order #37 called for the preparation and approval of a comprehensive report concerning the operations of each State authority; and

WHEREAS, the report shall set forth the significant actions of the Commission; and

WHEREAS, since the report is to be done on an annual basis and it includes much of the same information as the Commission's Annual Report, which is required by the Pinelands Protection Act, the two reports have been combined since 2007 as a cost savings measure to eliminate waste and promote efficiency as called for in Executive Order #37; and

WHEREAS, pursuant to N.J.S.A. 13:18A-5h, no action authorized by the Commission shall have force or effect until ten (10) days, Saturdays, Sundays and public holidays excepted, after a copy of the minutes of the meeting of the Commission has been delivered to the Governor for review, unless prior to expiration of the review period the Governor shall approve same, in which case the action shall become effective upon such approval.

NOW, THEREFORE BE IT RESOLVED that the attached 2015 Annual Report be approved, submitted to the Governor's Authorities Unit and posted on the Commission's web site.

Record of Commission Votes

	AYE	NAY	NP	A/R*		AYE	NAY	NP	A/R*		AYE	NAY	NP	A/R*
Ashmun	X				DiBello	X				McGlinchey	X			
Avery	\times				Galletta	X				Prickett	X			
Barr	X				Jannarone	又				Quinn	X			
Brown			X		Lloyd	X				Rohan Green	×			
Chila	<u>X</u>				Lohbauer	人				Earlen	×			

* A = Abstained / R = Recused

Adopted at a/meeting of the Pinelands Commission

Nancy Wittenberg
Executive Director

Sean W. Earlen Chairman



Mission Statement of the New Jersey Pinelands Commission

The mission of the New Jersey Pinelands Commission is to preserve, protect and enhance the natural and cultural resources of the Pinelands National Reserve, and to encourage compatible economic and other human activities consistent with that purpose.

Cover photo: The Halloween pennant (Celithemis eponina) is a dragonfly found in some of the natural Pinelands ponds being examined as part of the Pinelands Commission's Pond-vulnerability Study.

New Jersey Pinelands Commission 2015

Gubernatorial Appointees

Candace M. Ashmun D'Arcy Rohan Green Edward Lloyd Richard H. Prickett Bob Barr (March 16 - December) Robert Jackson (January - March 13) Mark S. Lohbauer, Chairman Gary Quinn

U.S. Secretary of the Interior's Appointee

Joseph DiBello

County Appointees

Atlantic County
Paul E. Galletta, Vice Chairman*
(*July - December)

Burlington County Sean W. Earlen

Camden County
Edward McGlinchey

Cape May County William J. Brown

Cumberland County

Gloucester County

Jane Jannarone Francis A. Witt (January-December 31)

Ocean County

Alan Avery, Jr., Vice Chairman* (*January - June)

Executive Director

Nancy Wittenberg

New Jersey Pinelands Commission

P.O. Box 359 New Lisbon, NJ 08064 Photo: (609) 894-7300 Fax: (609) 894-7330

E-mail: info@njpines.state.nj.us Website: www.nj.gov/pinelands

Pinelands Commission Highlights for 2015

- Commission gains new gubernatorial representative. Pages 1-2.
- Commission staff continue work on rule changes prompted by Plan Review process. Pages 2-3.
- Commission completes work to develop a new software tool that can evaluate risks posed by uncapped landfills in the Pinelands. Page 4.
- Commission provides funding to help permanently preserve a 475-acre property in Wood-land Township, Burlington County. Pages 4-5.
- Commission launches a new round of land acquisition funding. Page 5.
- Commission scientists continue to carry out its Long-term Environmental Monitoring Program. Page 6.
- Commission scientists monitor water quality and hydrology at 99 ponds as part of the Pond-vulnerability Study. Page 7.
- Commission scientists continue field work on the Created-wetland Study. Page 8.
- Commission approves 29 public development applications in the Pinelands Area. Pages 9-10.
- Commission staff continue to develop a new interactive mapping system that will provide the public with key information about land in the Pinelands. Page 11.
- The 26th annual Pinelands Short Course draws 500 attendees and features a new track of family-friendly courses. Pages 12-13.
- Commission completes major project to overhaul and redesign its website. Pages 13-14.
- Commission receives and review four bids to fabricate and install interpretive exhibits at the Richard J. Sullivan Center. Page 15.

Commission Gains New Member in 2015

The Pinelands Commission gained a new member in 2015, as Bob Barr joined the Commission as a gubernatorial appointee.

A resident of Ocean City, Cape May County, Barr is a community activist for the disabled. In that capacity, he reviews legislation at the Federal and State level and makes recommendations for legislators through the Regional Family Support Council. He also works one-on-one with other disabled individuals, helping them to access information and support concerning disabilities, their rights and available assistance. Barr is a current member of the Ocean City Council, and he serves as the President of the Ocean City Community Association. He is also a member of the Board of Directors for both the Ocean City Housing Authority and the Ocean City Exchange Club. Mr. Barr holds a Bachelor's of Arts in Communications from Richard Stockton College.



Bob Barr of Ocean City joined the Pinelands Commission as a gubernatorial appointee in March 2015. He was sworn in by Deputy Attorney General Helene Chudzik (left). Photo/Paul Leakan

Barr replaced Robert Jackson, a Middle Township resident of who served as a gubernatorial appointee on the Commission from June 2008 to March 2015. During his tenure on the Commission, Jackson served on the Policy and Implementation Committee, the Public and Governmental Programs Committee, the Permanent Land Protection Committee and the Plan Review Committee. On May 8, 2015, the Commission voted unanimously to adopt a resolution expressing its appreciation for Jackson's service as a Commissioner.

The Commission experienced another change in membership when longtime Gloucester County appointee Fran Witt stepped down from the Commission on December 31, 2015. A resident of National Park, Witt had been a member of the Commission since February 13, 2004. During his tenure, he served on the Personnel and Budget Committee, Public and Governmental Programs Committee and the Audit Committee. (Editor's Note: On February 12, 2016, the Commission unanimously adopted a resolution thanking Witt for his service as a Commissioner).

The Pinelands Commission's 15-member board consists of seven members who are appointed by the New Jersey Governor, one member appointed by each of the seven Pinelands counties, and one member appointed by the U.S. Secretary of the Interior. Commission members serve staggered, three-year terms and are uncompensated for their service.

Chapter 1: Land Use & Planning

Pinelands Comprehensive Management Plan (CMP) Amendments

Throughout 2015, the Commission's staff continued to work on a series of possible rule changes that were recommended through the recent in-depth review of the Pinelands Comprehensive Management Plan (CMP), the rules that govern land use, development and natural resource protection in the Pinelands Area.

The Commission issued *The Fourth Progress Report on Plan Implementation* in 2014, marking the culmination of the Plan Review process. (The report can be downloaded at: http://www.nj.gov/pinelands/cmp/planreview/PR%20reports/PlanReviewReportFinalDraft.pdf.)



In 2015, the Commission continued to work on several proposed rule changes that were identified during the recent Plan Review process. Photo/Paul Leakan

The report includes dozens of suggested changes aimed at strengthening the Commission's implementation of the CMP. The Commission's staff took steps to address several of those recommendations in 2015.

Commission staff undertook a thorough review of the CMP's sign regulations. In recent years, a number of municipalities have adopted ordinances that authorize the use of signs that feature digital technology,

including video, flashing lights and changing text. The CMP, however, prohibits the use of motion and changing lights in onand off-site signs. Staff is reviewing its on-

and off-site sign standards to address whether and where digital sign technology should be permissible in the Pinelands.

Commission staff also continued to work on possible rule changes that would enhance the Pinelands Development Credit Program (see page 6 for more information) and better protect the Black Run Watershed, an area of southern Medford and Evesham townships that contain an abundance of important natural resources.

The Commission also formed two new advisory committees in 2015 to address CMP standards and procedures.

The new Memorandum of Agreement (MOA) Policy Advisory Committee is an ad hoc committee composed of Commissioners and members of the public. The Committee is charged with examining the intergovernmental memorandum of agreement process described in the CMP, reviewing the history of its implementation, and advising the full 15-member Commission as to whether amendments should be made to provide more clear policy direction on the process and substance of intergovernmental agreements. The MOA Committee met five times in 2015 and drafted revisions to the existing MOA process for the full Commission's consideration.

The new Agriculture Committee reviews agriculturally-related policy issues, including proposed amendments to the CMP, permitting requirements, proposed legislation and rulemaking efforts by other agencies, and makes recommendations to the full Commission. The Committee met four times in 2015. It discussed a wide-range of agricultural issues, including the possible expansion of economic opportunities (recreational and commercial) on agricultural lands in the Pinelands Area.

Long Term Comprehensive Wastewater Plan in Hammonton

In 2015, the Pinelands Commission and the Town of Hammonton continued to make significant progress to reduce the discharge of treated wastewater from the Town's wastewater treatment plant to Hammonton Creek.

The beneficial reuse of treated wastewater by Hammonton will allow the Town to reduce the amount of wastewater that's pumped to its underperforming infiltration lagoons. Those lagoons have failed to infiltrate the large volumes of wastewater as originally anticipated by the system designers. The beneficial reuse of treated wastewater via drip irrigation combined with the reduction of extraneous flows that leak into the sewer system are expected to ease the hydraulic load previously placed upon the Town's infiltration lagoons.

Treated wastewater is being diverted from the infiltration lagoons to a 26 acre overland drip irrigation system that was installed in 2015. The overland drip irrigation system supplies nearly 500,000 gallons of treated wastewater daily to wooded areas at the Town's wastewater facility, which is located along Boyer Avenue.

Also in 2015, the Town installed the first phase of a multiple depth subsurface drip irrigation system to irrigate recreational turf fields adjacent to the infiltration lagoons.

Further, the Town is implementing a program to identify and prioritize for repairs areas of the sewer system that are prone to inflow and infiltration of stormwater and groundwater to further reduce extraneous hydraulic loading of the infiltration lagoon system.

All of these improvements are the direct result of the Commission's efforts to fully implement the CMP requirements that prohibit the discharge of treated wastewater into surface water bodies in the Pinelands Area.

Assessment of Uncapped Landfills in the Pinelands Area

In 2015, the Commission completed its work with the U.S. Geological Survey (USGS) to develop a software tool that can be used to preliminarily evaluate the potential ecological and public health risks associated with uncapped landfills in the Pinelands Area. The groundwater transports model provides information necessary to characterize the "level of concern" posed by potential leachate plumes from 61 Pinelands landfills to nearby wetlands, surface water bodies, streams, ponds and drinking water wells. The screening-level analysis provides information that will help the Commission review proposals for the closure and reuse of landfills.

The study expands a pilot project that Commission staff completed in 2010. Under that project, staff reviewed the New Jersey Department of Environmental Protection's (NJDEP) files on select, uncapped landfills in the Pinelands and compared leachate contaminant levels in landfill monitoring wells to various regulatory standards. The USGS work built upon this pilot study and included fate and transport modeling to determine likely leachate contaminant levels at nearby receptors.

Review of Municipal Ordinances

Amendments to certified county and municipal master plans and land use ordinances must be submitted to, and approved by, the Commission. During 2015, the Commission received and reviewed 70 ordinance and master plan amendments from 29 different municipalities.

Chapter 2: Permanent Land Protection

Pinelands Conservation Fund

In June 2015, the Pinelands Commission helped to preserve a 475-acre property that has expanded one of the Pinelands' ecological gems.

The Commission provided \$28,597 of the total \$418,142 cost to acquire the Zemel property, which is located in the Pinelands Preservation Area District along Route 72 and Route 532 in Woodland Township, Burlington County.


The New Jersey Conservation Foundation (NJCF) purchased the property with funding from the Pinelands Commission, the state Green Acres Program, the Victoria Foundation, the William Penn Foundation, the Open Space Institute, the Helen & William Mazer Foundation,

Conservation Resources Inc. and through private fundraising. NJCF then annexed the Zemel property to its Franklin Parker Preserve, increasing its size from 9,770 to 10,243 acres. The Franklin Parker Preserve was named after the Pinelands Commission's first Chairman.

The Zemel property features woodlands, streams and a series of trails. It provides habitat for dozens of threatened and endangered species.

The Commission launched a new round of acquisitions through the PCF in 2015. The Commission allocated a total of \$750,000 for the new round, and it received a total of 11 applications for funding. The Commission's staff evaluated the 11 projects based on a series of established criteria, including project size, development threat, habitat quality and project feasibility. Staff also conducted site visits. The Commission's Policy and Implementation Committee approved grants for five projects in three counties. (Editor's Note: Three of the five projects were acquired in 2016.)

From 2007 to 2015, the Commission approved the allocation of \$10.44 million to 38 projects in the Pinelands Area. Thirty-three of these projects have been completed (as of December 21, 2015), resulting in the permanent protection of



In 2015, the Pinelands Commission helped to preserve the 475-acre Zemel property (above) in Woodland Township, Burlington County.

Photo/Paul Leakan

31, 2015), resulting in the permanent protection of 7,700 acres.

The PCF was created in 2004 as part of an agreement with the New Jersey Board of Public Utilities to permit the construction and upgrade of an electric transmission line through eastern portions of the Pinelands. Under the agreement, the special fund was established to further the Pinelands protection program and ensure a greater level of protection of the unique resources of the Pinelands Area. The utility that built the transmission lines, Atlantic City Electric (formerly Conectiv), provided \$13 million to establish the fund. The policies for the PCF originally set forth three principal objectives: permanent land protection, planning and research activities and community planning and design.

Pinelands Development Credit Program

The Pinelands Development Credit Program is a regional transfer of development rights program that preserves important agricultural and ecological land. Pinelands Development Credits (PDCs)

are allocated to landowners in Pinelands-designated Preservation, Agricultural and Special Agricultural Production Areas, which are the sending areas. These credits can be purchased by property owners and developers who are interested in developing land in Pinelands-designated Regional Growth Areas, which serve as the receiving areas, and can be used to increase the densities at which they build. Once those credits are "severed" from a sending area property, the property is permanently protected by a conservation or agricultural deed restriction and credits on the property can be sold. Credits are bought and sold in one-quarter credit units called "rights."

During 2015, 15 rights were severed, protecting 158 acres of land. A total of 6,012 rights were severed from 1982 to 2015, protecting 51,581 acres. In 2015, the mean sales price of PDCs was \$8,582 per right.

Chapter 3: Science and Research Activities

Long-term Environmental Monitoring Program

In 2015, Commission scientists continued to carry out parts of its Long-term Environmental Monitoring Program.

Since the 1990s, the Commission has conducted surveys at hundreds of sites in the Pinelands in an effort to characterize the effect of existing land-use patterns on aquatic and wetland resources and to monitor long-term changes in these resources. Commission scientists sampled water quality, vegetation and fish in streams and impoundments, and frogs and toads in impoundments in the Mullica River, Rancocas Creek, Great Egg Harbor River, and Barnegat Bay watersheds. Staff has completed two rounds of surveys in each of the four watersheds and has prepared the survey data for analysis.

Since 2005, Commission scientists have measured water quality at 47 stream sites on a monthly or bimonthly basis. In 2015, Scientists completed a draft trend analysis of pH and specific conductance at the 47 stream sites to determine whether or not these parameters were changing over time. Specific conductance is a measure of dissolved solids in the water, and pH refers to the level of acidity in water.

Each month, scientists record water levels at 35 forest plots and 30 ponds, and maintain continuous water-level recording devices installed in seven other ponds. The Commission has monitored calling frogs and toads at 20 ponds since 1996.

Pond-vulnerability Study

Commission scientists continued to make progress on a study to characterize the vulnerability of Pinelands ponds to surrounding land uses. Scientists began the first phase of the project by using aerial photography to compile an inventory of approximately 3,000 natural Pinelands ponds. Ninety-nine of these ponds were selected for the study. In 2015, scientists continued to monitor water quality and hydrology at all 99 ponds and completed plant and animal surveys at 24 of the ponds.



In 2015, Commission scientists completed plant and animal surveys as part of the pond-vulnerability study. This included surveys of native Carpenter frogs.

Photo/John Bunnell

These ponds are typically called "intermittent" because they are not usually connected to streams and occasionally dry out, creating largely fishless environments that serve as important breeding grounds for frogs and toads such as the rare Pine Barrens treefrog. Intermittent ponds also provide habitat for many rare plants.

During the course of the research project, Commission scientists will quantify the impact of land use on these ponds.

The Commission will identify and prioritize ponds that need enhanced protection and may evaluate potential planning and regulatory measures to better protect these ponds.

The study is being funded, in part, by a \$350,524 grant from the U.S. Environmental Protection Agency (EPA). The Commission is supplementing the EPA grant funding by contributing \$116,841 from its Pinelands Conservation Fund (please see pages 4-5 for more information about the Fund).

Created-wetland Study

Like natural wetlands, created wetlands can provide the habitat necessary for wetland-dependent plants and animals, especially in human-dominated landscapes where natural wetlands may have been degraded or eliminated. As part of another study, Commission scientists mapped the location of two types of created wetlands commonly found in the Pinelands, shallow excavations that intercept the groundwater (excavated ponds) and excavations designed to receive stormwater (stormwater basins). About 2,000 excavated ponds and 1,700 stormwater basins have been mapped. Fifty-two excavated ponds and 46 stormwater basins were selected for the study.



Marsh seedbox (*Ludwigia palustris*) is one of the plants often found in stormwater basins, which are being investigated as part of the Created-wetland Study.

Photo/Kim Laidig

As part of the study, scientists will compare water-quality, hydrologic, and biological attributes between both types of created wetlands and the natural ponds from the Pondvulnerability Study described above. In collaboration with the U.S. Geological Survey and Montclair University, sites that represent a subset of each type of wetland are being sampled for current-use pesticides and emerging-amphibian pathogens. In 2015, scientists monitored water quality and hydrology at all 98 created wetlands and surveyed plant and animal assemblages at 14 of the excavated ponds and 20 of the

stormwater basins. In 2015, eight more sites were sampled for these parameters.

The study is being funded by a \$361,317 grant from the U.S. EPA and a \$120,439 match by the Commission through the Pinelands Conservation Fund (please see pages 4-5 for additional information about the Fund).

Pinelands Research Series

The Pinelands Research Series was initiated in 2012 to provide a regular forum for scientists to present and discuss Pinelands-related research. This is a free event that is open to the public and hosted by the Commission.

In 2015, the Commission hosted nine presentations that covered a wide range of research topics, including the private well testing act, mercury monitoring, cranberry research, timber rattlesnake genetics, bat monitoring, Barnegat Bay research, lichens, climate change in New Jersey, and the new species of Atlantic Coast leopard frog.

A full listing of previous and upcoming presentations can be found on the Commission's website at: http://www.nj.gov/pinelands/science/pineseries/



The Commission hosted nine presentations as part of the Pinelands Research Series in 2015, including a talk that focused on timber rattlesnake genetics.

Photo/John Bunnell

Chapter 4: Regulatory Activities

Permitting

The Commission's staff reviews municipal and county permitting decisions and development approvals to determine potential impacts on Pinelands natural resources. In 2015, the Commission's Project Review Office received 381 new applications (including public and private applications).

During the year, actions were taken on 1,586 applications. A total of 29 actions were taken on applications through the Local Review Officer Program, which expedites the approval process by having municipal officers review certain applications, without the need for the Commission's review first, and through streamlining agreements.

The Pinelands Commission approved 29 development applications from local, county and state entities in 2015. Among other noteworthy applications, the Commission approved:

- the construction of a 195-foot-high local communications tower in Monroe Township;
- the construction of a 551-square-foot sanitary sewer pump station and force main in Egg Harbor Township;
- road restoration activities, forestry and a forest fire fuel break in Washington Township;

- the construction of a 485-square-foot building addition at Seneca High School in Tabernacle;
- recreational improvements at the Michael Debbi Park in Buena Vista Township;
- the construction of a 996-square-foot potable water treatment building in Pemberton Township;
- the construction of a 50-acre solar facility at Joint Base McGuire-Dix-Lakehurst;
- the construction of 2,353-square-foot addition to an existing water treatment facility in Stafford Township;
- the construction of two traffic deceleration lanes in the Route 72 right-of-way in Barnegat Township;
- the construction of a 180-foot-high local communications tower in Manchester Township;
- forestry and forest fire management activities at Double Trouble State Park in Berkeley and Lacey townships;
- the construction of a 1,440-square foot equipment storage building, a 9,000-square-foot asphalt walking track and associated recreational improvements at the Chatsworth Elementary School in Woodland Township;
- construction of two 64-feet-high local communications facilities towers accessory to an existing emergency service building in Tabernacle;
- the construction of a 2,446-square-foot storage building in Winslow Township;
- improvements to the existing New Jersey Turnpike Authority Maintenance Facility in Barnegat Township; and
- the construction of a 3,312-square-foot municipal salt barn, a 1,657-square-foot vehicle wash building and a 1,424-square foot addition to an existing municipal garage in Upper Township.

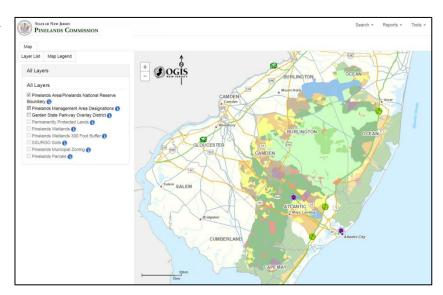
The Commission also has the authority to issue Freshwater Wetland General Permits in the Pinelands Area on behalf of the New Jersey Department of Environmental Protection. The Commission issued seven such permits in 2015.

New Interactive Mapping Tool

In 2015, the Pinelands Commission's staff continued its work to develop a new interactive mapping system that will provide applicants and other members of the public with key information about land in the Pinelands.

Commission staff members are working with the New Jersey Office of Information Technology to development the system, which will be accessible on the Commission's website.

Users will be able to perform both a quick search and a more detailed search. In the first case, the public will be able to search a parcel by selecting the county and municipality, then entering the block and lot. Once the search is complete, the system will provide an instant determination on whether the parcel is located in the Pinelands Area. Users have the option to then run a report that will provide detailed information such as the Pinelands Management Area designation and the possible presence of



Above: The Commission's new interactive mapping system will enable the public to determine whether a parcel is located in the Pinelands. The system will also provide more detailed information, such as the Pinelands Management Area, municipal zoning, soils data and the possible presence of wetlands.

wetlands. In the second case, users can choose to run a more detailed search of a parcel. By doing so, users will have access to additional features such as the ability to search by address and other data layers.

Commission staff members continue to refine and test the system, which is anticipated to be available to the public by the end of 2016.

Violations

The Pinelands Commission continues its efforts to provide assistance to municipalities in pursuing and resolving violations of the local land use ordinances and Pinelands regulations. A total of 74 violations were identified in 2015.

Chapter 5: Public Information, Participation & Education

Outreach and Education

The Commission's Communications and Public Programs Office staff handled 150 press inquiries and responded to more than 1,000 public inquiries regarding the Pinelands in 2015.

Staff organized and carried out its ninth annual, Pinelands-themed World Water
Monitoring Challenge event.
Held at the historic Batsto
Village, the event attracted
more than 200 students and
teachers who gauged Pinelands
water quality and learned about
the importance of protecting
the region's unique natural and
historic resources.



Pinelands Commission staff helped students sample for fish in Batsto Lake during the ninth annual Pinelands-themed World Water Monitoring Challenge. Photo/Janet Pierce

The students measured the levels of pH or acidity in water, as well as water clarity, temperature and dissolved oxygen. Water in the Pinelands is generally undisturbed, has a low pH and low dissolved solids, enabling it to support uniquely adapted Pinelands plants and animals. The students' findings were posted on the World Water Monitoring Day Web site, where test results can be compared over time. In addition to assisting with the water tests, staff from the Pinelands Commission used nets to catch native Pinelands fish and demonstrated how the Commission protects wetlands and habitat for rare plants and animals. Commission staff members educated approximately 1,040 students during in-class education programs and field trips in 2015.

Pinelands Short Course

The 26th annual Pinelands Short Course featured 35 presentations that explored the unique history, ecology, culture and music of the Pinelands. The daylong event was held at The Richard Stockton College of New Jersey in Galloway Township, Atlantic County on March 14, 2015.

More than 500 people attended the Short Course. The event included 22 new programs, including a new track of family-friendly courses aimed at instilling a sense of stewardship among younger people. The new courses included presentations on the Pinelands Jetport, Pinelands Lichen Ecology, the Neonate Ecology of the Northern Pine Snake, the Jersey Devil and the Origins of New Jersey, Lost Towns of the Pines, Investigating the Pygmy Forest, the Battle of Chestnut Neck, Wetlands and Hydrologic Gradients. From Tidal Freshwaters to the Ocean: Fishes of the Mullica River - Great Bay Estuary, From the Lens: Learning to Appreciate the Pinelands through Photography, Wilderness Survival Fundamentals, Waste Management/Recycling in the Pinelands, Thomas Wesley Stern Band (live music), Land Use Planning for Barnegat Bay, A Trip Down the Great Egg Harbor River, Birding the Pinelands at Richard Stockton College,



The 26th annual Pinelands Short Course featured 35 presentations, including one on birding (shown above).

Photo/Paul Leakan

Still Days: A Biographical Presentation on Dr. James Still, Using GIS to Identify the Patterns of Land Use Change in the Pinelands, Sea Creatures with Amazing Features, Lenape Living in the Pines, Birding 101: Learning the Basics of Birdwatching and Get Youth Hooked on Fishing.

The event is registered with the New Jersey Department of Education, and professional development credits are available to New Jersey teachers who attend.

New Pinelands Commission website:

In 2015, the Commission completed a major project to overhaul and redesign its official website (http://www.nj.gov/pinelands).

The Commission last redesigned its website in 2005. The State of New Jersey's website technology has improved significantly since that time, providing for more flexibility and new features that can increase the ease of navigation.

The Commission began building the new site, along with designers and programmers from the New Jersey Office of Information Technology, in October 2014. Prior to building the new website, Commission staff conducted an online survey to ask applicants, officials, residents and other members of the public about what they like or dislike about the agency's old site. The



The Commission redesigned its new website to make navigation far simpler and to improve the agency's communications with the public.

public requested that the new site be reorganized to make it easier to find information. They also wanted meeting dates to be displayed more prominently, and they wanted a better mechanism to submit written comments or questions.

The new site went live on May 4, 2015. It features a slideshow of Pinelands plants, animals and landscape scenes that rotate at the top of the page. The slideshow images will be swapped out twice per season, and a total of 56 different images will be displayed throughout the year.

Website users can now use place their cursor over each main topical section, prompting all of the subsections and/or documents to drop down. The feature

enables users to access those subsections and other documents with one click of a mouse. For example, meeting agendas and the online version of the Comprehensive Management Plan (CMP) can now be downloaded directly from the Home page. Previously, it took several clicks to access those documents.

The new site also includes a new Image/Video library with nearly 200 high-resolution, digital photos of Pinelands agriculture, animals, history, landscape and plants. All of the photos were taken by Commission staff.

New form-based e-mail systems have been created for the public to submit formal, written comments on various matters, such as pending resolutions or proposed amendments to the CMP. The public can also use the form-based e-mail system to send questions or comments regarding development applications or Commission decisions. In addition, a new Fee Calculator that applicants can use to determine their development application fee also has been created. Applicants simply type in their proposal, such as the number of dwelling units, and the new system calculates their fee.

Pinelands Visitor Center:

In 2015, the Commission continued to make progress on a project to convert a portion of its headquarters into an official Pinelands Visitor Center

The Commission received four bids to create and install exhibits in the Richard J. Sullivan Center for Environmental Policy and Education, which is located on 15 Springfield Road in Pemberton, NJ. The Commission posted a Request for Proposals (RFP) on its website on September 2, 2015, and prospective contractors had until October 14, 2015 to submit their



In 2015, the Commission received four bids to build and install Pinelands exhibits (as shown above) as part of the agency's plans to convert a portion of the Richard J. Sullivan Center into a Pinelands Visitor Center.

Illustration/Content Design

bids. An RFP Evaluation Committee composed of staff members and a representative from the Commission's Educational Advisory Council reviewed and scored the bids. (Editor's Note: In February 2016, the Commission voted to authorize the Executive Director to enter into a contract with Drill Construction of West Orange, NJ, to undertake the project.)

The exhibits were designed with funding from the National Park Service. The Commission is funding the fabrication and installation of the exhibits with monies from the Education and Outreach component of the Pinelands Conservation Fund.

Chapter 6: Finances

Fiscal & Budget

The Commission's Operating Budget for Fiscal Year 2016 totaled \$4,641,712. Of this, \$4,013,459, or 86% percent, was budgeted for personnel expenses.

Budgeted revenue sources included \$288,000 in federal grants, a \$2,499,000 State appropriation, \$784,152 in State grants and other State funding, \$425,000 in application fees and \$645,560 from the Commission's fund balance and reserves.

The 2016 budget for the Kirkwood-Cohansey Study, funded through legislation passed in 2001, was \$225,965. The budget for the Pinelands Conservation Fund was \$2,011,794.

Once it is completed, the Commission's Audit Report for Fiscal Year 2015, which ended June 30, 2014, will be posted on the State Auditors web site. The website address is: http://www.njleg.state.nj.us/legislativepub/auditreports_department.asp. The report also will be available on the Pinelands Commission's web site: www.nj.gov/pinelands.

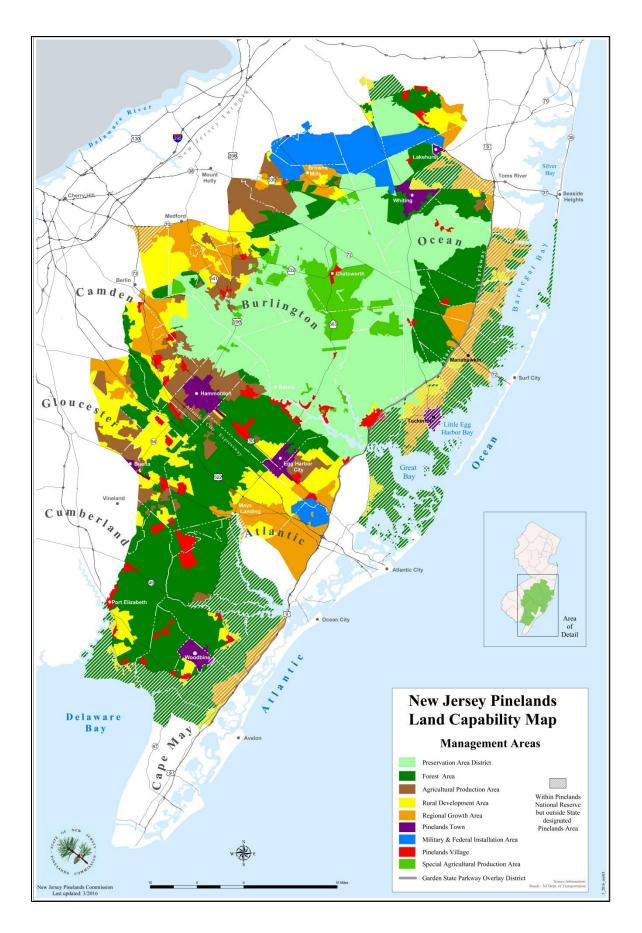
Pinelands Application Fees

Since April 2004, the Pinelands Commission has received application fees to partially underwrite the direct costs associated with reviewing development applications in the Pinelands Area. During Fiscal Year 2016, unaudited application fee revenues totaled \$646,000 (\$118,000 more than Fiscal Year 2015).

Certification

As required by State Executive Order #37, all State authorities are required to certify that during the preceding year the authority has, to the best of its knowledge, followed all of the authority's standards, procedures, and internal controls. I hereby certify to the best of my knowledge that, during the 2015 calendar year, all of the Commission's standards, procedures, and internal controls were followed.

Nancy Wittenberg
Executive Director





TITLE:

To Authorize the Executive Director to accept a grant from The Academy of Natural Sciences of Drexel University through the William Penn Foundation to conduct a study titled, "Point and Non-point Sources of Endocrine Disrupting Compounds and the Potential Effects on Fish and Frogs in the New Jersey Pinelands"

Commissioner _	Conhaver	moves and Commissioner	Procett	
seconds the mot	ion that:			

WHEREAS, the William Penn Foundation has provided funding for the Delaware River Watershed Initiative to protect and restore the water quality and overall ecological health of the Delaware River Watershed; and

WHEREAS, the Kirkwood-Cohansey aquifer system within the Pinelands Area was designated as one of the eight cluster areas for conservation investment and research in the Delaware River Watershed; and

WHEREAS, the Delaware Watershed Research Fund was formed to support research that complements the broader watershed protection effort of the William Penn Foundation and will be administered by the Academy of Natural Sciences of Drexel University; and

WHEREAS, the Pinelands Commission submitted a letter of intent to the Academy of Natural Sciences for a proposed Endocrine Disruption Study titled, "Point and Non-point Sources of Endocrine Disrupting Compounds and the Potential Effects on Fish and Frogs in the New Jersey Pinelands;" and

WHEREAS, because endocrine disrupting chemicals have been linked to reproductive and developmental abnormalities in fish and amphibians and are a global environmental problem, the Academy of Natural Sciences invited the Pinelands Commission to submit a full research proposal for the Endocrine Disruption Study summarized in the letter of intent; and

WHEREAS, the full Commission was briefed on the proposed Endocrine Disruption Study and endorsed the submission of a full research proposal at its April 8, 2016 meeting; and

WHEREAS, a full proposal was submitted to the Academy of Natural Sciences to conduct the four-year Endocrine Disruption Study, which represents a collaboration between the Pinelands Commission, U.S. Geological Survey New Jersey Water Science Center, U.S. Geological Survey Leetown Science Center, and West Virginia Cooperative Research Unit; and

WHEREAS, surface water from streams with wastewater treatment plants and stormwater basins and ponds will be sampled for a suite of chemicals, native and non-native fish and frogs will be assessed for histological evidence of endocrine disruption, and the results will be compared to those from minimally impacted reference sites; and

WHEREAS, the results of the study will provide information on the types of endocrine disrupting chemicals present below wastewater treatment plants and in stormwater basins and ponds, and whether or not evidence of endocrine disruption is present in native and non-native fish and frogs from these habitats; and

WHEREAS, the Academy of Natural Sciences has awarded a \$450,000 grant to the Pinelands Commission for the Endocrine Disruption Study; and

WHEREAS, the Pinelands Commission will contribute \$125,000 and the U.S. Geological Survey will provide \$109,800 in matching funds towards the Endocrine Disruption Study; and

WHEREAS, the Pinelands Commission wishes to accept the grant from the Academy of Natural Sciences; and

WHEREAS, pursuant to N.J.S.A. 13A-5h, no action authorized by the Commission shall have force or effect until ten (10) days, Saturdays, Sundays, and public holidays excepted, after a copy of the minutes of the meeting of the Commission has been delivered to the Governor for review, unless prior to expiration of the review period the Governor shall approve same, in which case the action shall become effective upon such approval.

NOW, THEREFORE BE IT RESOLVED that the Pinelands Commission hereby accepts the grant from the Academy of Natural Sciences of Drexel University with a total project cost of \$684,800.

BE IT FURTHER RESOLVED that the Executive Director is authorized to execute separate agreements with the U.S. Geological Survey New Jersey Water Science Center, U.S. Geological Survey Leetown Science Center, and West Virginia Cooperative Research Unit to implement the Endocrine Disruption Study consistent with the attached work plan and associated budget.

Record of Commission Votes

Ashmun			DiBello	X	McGlinchey	X.		
Avery	X		Galletta	X	Prickett	X		
Barr	Z		Jannarone	X	Quinn	×.		
Brown		X	Lloyd	X	Rohan Green	X		

* A = Abstained / R = Recused

Adopted at a meeting of the Pinelands Commission

Lohbauer

Nancy Wittenberg
Executive Director

Sean W. Earlen

Earlen

Chairman

AYE NAY

NP